





EUROPEAN GNSS (GALILEO) INITIAL SERVICES

OPEN SERVICE

QUARTERLY PERFORMANCE REPORT APRIL - JUNE 2018

TABLE OF CONTENTS

1	INTRODUCTION	1
2	EXECUTIVE SUMMARY	4
3	INITIAL OPEN SERVICE RANGING PERFORMANCE	8
3.1	Availability of the Galileo SF/DF Ranging Service	8
3.2	Per-slot Availability of HEALTHY Signal in Space	9
3.3	Galileo Signal in Space Ranging Accuracy	10
4	UTC DISSEMINATION AND GGTO DETERMINATION PERFORMANCE	13
4.1	Availability of the Galileo Time Correlation Parameters	13
4.2	Accuracy of Galileo Time Correlation Parameters	15
5	GALILEO POSITIONING PERFORMANCE	18
5.1	Availability of Global Horizontal Dilution of precision (HDOP)	18
5.2	Availability of Galileo Horizontal Positioning	19
5.3	Galileo measured Positioning Performance	20
6	TIMELY PUBLICATION OF NOTICE ADVISORY TO GALILEO USERS (NAGUS)	27
7	REFERENCES	29
8	LIST OF ACRONYMS	30

LIST OF FIGURES

Figure 1: Monthly Availability of the Galileo SF/DF Ranging Service	8
Figure 2: "Per-Slot" availability of HEALTHY Signal in Space for the reporting period	9
Figure 3: Monthly Galileo SIS Ranging Accuracy (95 th percentile) "for any satellite", measured during reporting period for worst-case, Dual-Frequency (DF)	11
Figure 4: Monthly Galileo SIS Ranging Accuracy (95 th percentile) "for any satellite", measured during the reporting period for worst-case, Single-Frequency (SF)	11
Figure 5: Monthly Galileo SIS Ranging Accuracy (95 th percentile) "over all satellites" (constellation average), measured during the reporting period	12
Figure 6: Monthly availability of the UTC Determination Service during the reporting period	13
Figure 7: Annually normalised availability of the GGTO Determination, during the reporting period	14
Figure 8: 95 th Long-term 95% percentile of UTC Time Dissemination Accuracy	15
Figure 9: Long-term 95 th percentile of GGTO Determination Accuracy	16
Figure 10: Long-term 95 th percentile of UTC Frequency Dissemination Accuracy	17
Figure 11: Availability of HDOP ≤ 5	18
Figure 12: Availability of the Galileo Horizontal Positioning Service with Accuracy \leq 10 [m]	19
Figure 13: Horizontal Positioning Error (HPE) for "Galileo-only" users in April 2018	21
Figure 14: Horizontal Positioning Error (HPE) for "Galileo-only" users in May 2018	22
Figure 15: Horizontal Positioning Error (HPE) for "Galileo-only" users in June 2018	23
Figure 16: Vertical Positioning Error (VPE) for Galileo only users in April 2018	24
Figure 17: Vertical Positioning Error (VPE) for Galileo only users in May 2018	25
Figure 18: Vertical Positioning Error (VPE) for Galileo only users in June 2018	26

LIST OF TABLES

Table 1a: Galileo Reported Constellation Information	2
Table 1b: New Galileo Space vehicles under commissioning	2
Table 2: GSC main information web pages for Galileo status	3
Table 3: MPL Fulfilment Status Dashboard (1/2)	4
Table 4: MPL Fulfilment Status Dashboard (2/2)	5
Table 5: GSC web pages for Galileo User Notifications (NAGUs)	27
Table 6: NAGUs published during Ouarter	28

1 INTRODUCTION

This document is the *Galileo Initial Open Service (IS OS) Public Performance Report* for the period of April, May and June 2018. Following the declaration of Initial Services in December 2016, a new edition is published after each quarter, in order to provide the public with information about the Galileo Open Service measured performance statistics.

The document reports on the following performance parameters, with respect to their Minimum Performance Levels (MPLs) declared in the [OS-SDD]:

- Galileo Initial Open Service Ranging Performance;
- ♦ Galileo UTC Dissemination and GGTO Determination Performance;
- ♦ Galileo Positioning Performance;
- ♦ Timely Publication of Notice Advisory to Galileo Users (NAGUs)¹.

The document comprises the following sections:

Section 1: Provides an introduction to this report, including the status of the Galileo constellation over the quarterly reporting period.

Section 2: Provides an executive summary describing the achieved performance. Details are reported in the following chapters

Section 3: The Initial Open Service Ranging Performance comprises three subsections: "Availability of the Galileo SF/DF Ranging Service", "Per-slot Availability of HEALTHY Signal in Space" and "Galileo Signal in Space Ranging Accuracy".

Section 4: The "UTC Dissemination and GGTO Determination Performance" is presented in two subsections: the "Availability of the Galileo Time Correlation Parameters" and the "Accuracy of Galileo Time Correlation Parameters". Performance is evaluated for the Universal Time Coordinated (UTC) Time & Frequency Dissemination service and the GST-GPS Time Offset (GGTO) Determination.

Section 5: The "Galileo Positioning Performance" is illustrated in three subsections: "Availability of Global Horizontal Dilution of precision (HDOP)", "Availability of Galileo Horizontal Positioning" and "Galileo measured Positioning Performance".

Section 6: The "Timely Publication of Notice Advisory to Galileo Users (NAGUs)" is analysed.

Section 7: The cited reference documents are listed.

Section 8: The adopted terms, acronyms and abbreviations are defined.

¹ NAGUs are issued publicly by the European GNSS Service Centre (GSC)

Table 1a: provides the status of the Galileo constellation for which the performance data has been measured over the reporting period.

Satellite Code	SV ID (PRN)	CCSDS ID [hex]	Orbital Slot	Status	
GSAT-0101	11	3A5	B05	Available	
GSAT-0102	12	3A6	B06	Available	
GSAT-0103	19	3A7	C04	Available	
GSAT-0203	26	263	B08	Available	
GSAT-0204	22	264	B03	Inactive spare ²	
GSAT-0205	24	265	A08	Available	
GSAT-0206	30	266	A05	Available	
GSAT-0207	7	267	C06	Available	
GSAT-0208	8	268	C07	Available	
GSAT-0209	9	269	C02	Available	
GSAT-0210	1	26A	A02	Available	
GSAT-0211	2	26B	A06	Available	
GSAT-0212	3	26C	C08	Available	
GSAT-0213	4	26D	C03	Available	
GSAT-0214	5	26E	C01	Available	

Table 1a: Galileo Reported Constellation Information

Satellite Code	SV ID (PRN)	CCSDS ID [hex]	Orbital Slot	Status
GSAT-0215	21	2C5	A03	Under commissioning
GSAT-0216	25	2C6	A07	Under commissioning
GSAT-0217	27	2C7	A04	Under commissioning
GSAT-0218	31	2C8	A01	Under commissioning

Table 1b: New Galileo Space vehicles under commissioning

² GSAT-0204 (E22) was removed from active service on 08/12/2017 for the purpose of constellation management (ref. NAGU: <u>2017045</u>). Therefore its performance is not reported in the Dashboard (ref.: Table 3).

For the most up-to-date information about the Galileo Constellation, please refer to the information published by the European GNSS Service Centre (GSC) on its website:

GNSS Service Centre Web Resources				
Constellation Status Information	https://www.gsc-europa.eu/system-status/Constellation- Information			
Reference Constellation Orbital and Technical Parameters	https://www.gsc-europa.eu/system-status/orbital-and-technical- parameters			
Incident Reporting (Galileo Incidents Report Form)	https://www.gsc-europa.eu/helpdesk/galileo-incident-report- form			
Interactive support to users (Galileo Help Desk)	https://www.gsc-europa.eu/contact-us/helpdesk			

Table 2: GSC main information web pages for Galileo status

The Galileo Helpdesk at GSC allows close interaction with users, both to support the exploitation of Galileo services and to collect relevant information on signal performance as observed by the users.

The GSC is also responsible for providing the timely Notice Advisory to Galileo Users (NAGU) messages, as detailed in Section 6.

2 EXECUTIVE SUMMARY

During this quarterly reporting period, the measured Galileo Initial Open Service performance figures generally exceed the Minimum Performance Level (MPL) targets specified in the [OS-SDD] with significant margins. The following dashboards summarize the compliance with MPLs, using the colour coding defined in the legend below:

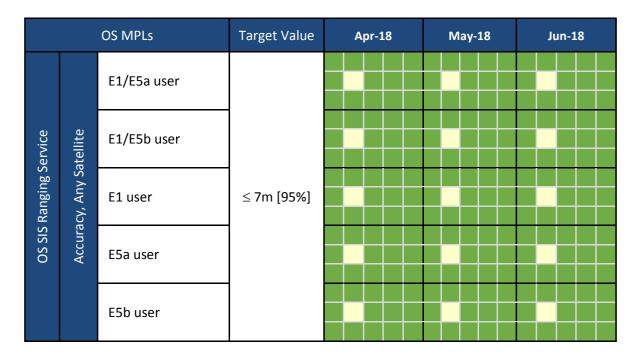


Table 3: MPL Fulfilment Status Dashboard (1/2)

GSAT-0101	GSAT-0102	GSAT-0103	GSAT-0210	GSAT-0214
GSAT-0203	GSAT-0204 ²	GSAT-0205	GSAT-0211	GSAT-0212
GSAT-0206	GSAT-0208	GSAT-0209	GSAT-0207	GSAT-0213

Allocation of Satellites in dashboard above

MPL measurement not available MPL measurement not provided. Satellite is an inactive constellation spare. Target Value for MPL is fulfilled Target Value for MPL is NOT fulfilled (less than 10% away from the Target Value) Target Value for MPL is NOT fulfilled (more than 10% away from the Target Value)

		OS N	1PLs	Target Value	Apr-18	May-18	Jun-18												
		E1/E5a user																	
	rer Al s	E1/E5b user																	
	Accuracy, Over All Satellites	E1 user		≤ 2m [95%]															
	ccura	E5a user																	
ng	A	E5b user																	
SIS Ranging			E1/E5a																
SIS			E1/E5b																
	Availability	Availability Availability	E1	≥ 87%															
			E5a																
			E5b																
		Ranging Service	SF / DF Worst Case @ WUL	≥ 87%															
	су	UTC Time Diss	emination	≤ 30ns [95%]															
	bility Accuracy	cura	cura	cura	cura	cura	cura	cura	ccura	ccura	ccura	ccura	ccura	UTC Frequenc	y Dissemination	< 3E-13 [95%]			
Timing		GGTO Determination		≤ 20ns [95%]															
Tin		UTC Determin	UTC Determination Service																
	Availability	GGTO Determination Service		≥ 80%															
User Interface	NAGU	Planned Timel	liness	≥ 1 day															
Us Inter	N	Unplanned Tir	meliness	≤ 3 days															

Table 4: MPL Fulfilment Status Dashboard (2/2)

Availability of the Galileo Ranging Service at the Worst User Location (WUL) had monthly value of **100**% during the whole reporting period, which is above expectations, where the MPL is **87**%. The "per-slot" **Availability of a Healthy Signal**, with average monthly values higher than **98.6**% for every Single-Frequency (E1-B, E5a, E5b) and Dual-Frequency combination (E1/E5a, E1/E5b), is also significantly better than the MPL of **87**%.

The **Signal in Space Ranging Accuracy** shows a 95th percentile monthly accuracy better than **0.83** [m] for individual space vehicles ("Any Satellite") on Single Frequency observables.³ For Dual Frequency signal combinations⁴, the figure is better than **0.78** [m]. Compliance with the [OS-SDD] MPL is achieved with large margin, with the maximum threshold fixed to **7** [m].

The average Ranging Accuracy **at constellation level** (over "All Satellites") provides figures "per signal" that are better than **0.50** [m] for Single Frequency signals and **0.41** [m] for Dual Frequency signal combinations. The specified [OS-SDD] MPL threshold of **2** [m] is therefore achieved.

The **Availability of the Galileo UTC Time Determination Service**, with constant monthly value of **100**% over the whole reporting period, comfortably exceeds the [OS-SDD] MPL target of **87**%.

The monthly **Availability of GGTO Determination** was **98.75**% in April, **99.13**% in May and **98.58**% in June. Annually normalised figures provided in §4.1 are obtained with an average applied since the last 12 months. The measured values are well above the [OS-SDD] MPL target of **80%**.

Excellent values are achieved for UTC Time Dissemination Service Accuracy (\leq 7.9 [ns]), UTC Frequency Dissemination Service Accuracy (normalized offset \leq 2.1×10⁻¹⁴) and the GGTO Determination Accuracy (\leq 5.9 [ns]), all computed by accumulating samples over the previous 12 months. The [OS-SDD] MPL targets, which are respectively 30 [ns], 3×10^{-13} and 20 [ns], are all met.

The monthly **Availability of HDOP** \leq **5** is over **81.75%**, while the monthly **Availability of Galileo Horizontal Positioning better than 10 [m]** is over **90%**. These figures are in line with the deployment status of the Galileo constellation during the reporting period (14 operational satellites) and with the expected minimum threshold for Initial Services, defined in the [OS-SDD] as **50%** in both cases. During the reporting period, the Availability of Horizontal Positioning better than 10 [m] reached **100%** in some parts of the service area. The Availability of HDOP \leq 5 was up to **99.57%**.

Availability figures are complemented with "Galileo-only" measured 3D positioning performance attainable when PDOP \leq 6. The 95th percentile of **Horizontal and Vertical 3D Positioning Errors** (HPE and VPE, correspondingly) did not exceed **2.94** [m] and **4.89** [m] respectively during the reporting period, as measured by reference receivers. In line with the [OS-SDD], no MPL is presently applicable to HPE and VPE values.

³ Ranging measurements on the OS signals E1, E5a, E5b.

⁴ Ranging measurements on OS signal combinations E1/E5a, E1/E5b.

Regarding **Publication of NAGUs**, [OS-SDD] MPLs are met during the whole period for both Planned and Unplanned events. The target of at least **24** hours before the start of a scheduled event is always achieved, as well as not more than **72** hours after an unscheduled one. Additional details about NAGU timeliness are presented in § 6.

3 INITIAL OPEN SERVICE RANGING PERFORMANCE

In this section of the report the following performance figures for the Galileo Initial Open Service are provided:

- Availability of the Galileo SF/DF Ranging Service.
- Per-slot Availability of HEALTHY Signal in Space.
- ♦ Galileo Signal in Space Ranging Accuracy.

3.1 AVAILABILITY OF THE GALILEO SF/DF RANGING SERVICE

The Availability of the Galileo SF/DF Ranging Service is computed at any user location as the percentage of time that the user is provided with at least one HEALTHY ⁵ Galileo Open Service (OS) Signal in Space (SiS).

The following figure shows the monthly availabilities of the Galileo Single Frequency (SF) and Dual Frequency (DF) Ranging Services at the Worst User Location (WUL). WUL is selected among the nodes of an equally spaced geographic grid, within the Navigation Service coverage area.

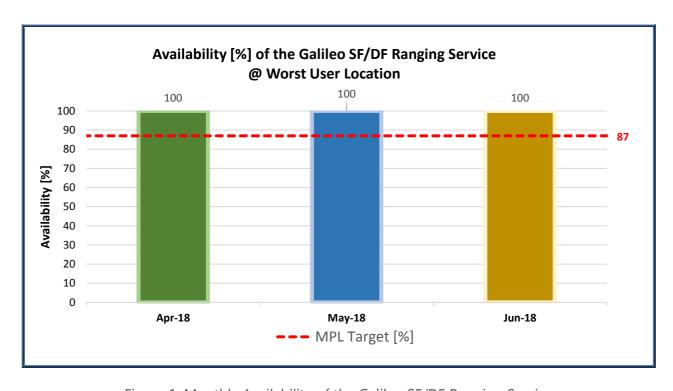


Figure 1: Monthly Availability of the Galileo SF/DF Ranging Service

⁵ HEALTHY Galileo Open Signal in Space is defined in [OS-SDD] .

The availability of the Galileo Single Frequency and Dual Frequency Ranging Service is always **100%** over the reporting period. This significantly exceeds the Minimum Performance Level from [OSSDD], which is specified as 87% ⁶.

3.2 PER-SLOT AVAILABILITY OF HEALTHY SIGNAL IN SPACE

The "Availability of HEALTHY Signal in Space" is defined, for each Galileo operational satellite, as the percentage of time that the specific satellite broadcasts HEALTHY ⁵ Galileo Open Service Signals in Space.

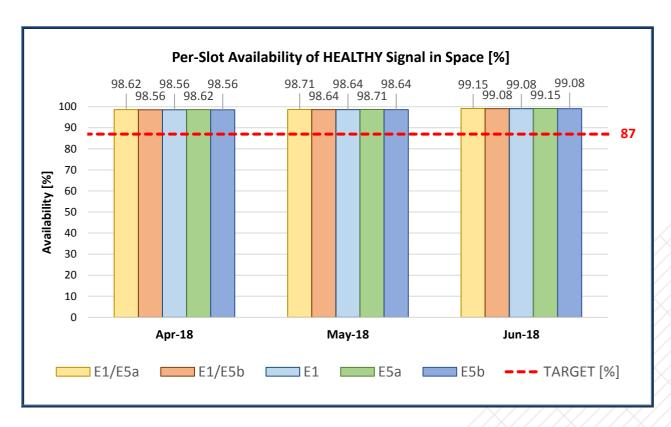


Figure 2: "Per-Slot" availability of HEALTHY Signal in Space for the reporting period

Figure 2 provides the Signal in Space "per slot" availability of Galileo HEALTHY Signals in Space, averaged over the entire constellation during the reporting period. The worst-case among the Single Frequency/Dual Frequency RF signals and signal combinations is considered, per each space vehicle, and for each month.

⁶ Ref.: [OS-SDD], §3.5.2 (Table 15) and §3.5.3 (Table 16)

⁷ The [OS-SDD] foresees an "annual normalisation", which is implemented with an incremental averaging process, accumulating data since the last 12 months. Data for each month takes into account only those space vehicles that are declared active members of the constellation during the whole month.

The [OS-SDD] Minimum Performance Level (MPL) specifies **87%** ⁸ as the target value for the annually normalised constellation average. With a moving average implemented starting from 2017, the monthly figures of better than **98.56%** are in line with the target annual figure.

3.3 GALILEO SIGNAL IN SPACE RANGING ACCURACY

The Galileo Signal In Space Error (SISE) vector provides the instantaneous difference between the Galileo satellite position/clock offset as obtained from the broadcast Navigation message, and the "true" satellite position/clock offset. The true orbit path and clock performance are precisely reconstructed using sophisticated tools. When projecting SISE to the user location, the obtained scalar value is also named Ranging Accuracy and represents the ranging error affecting a user receiver. The following figures show the 95th percentile of the monthly global average of the instantaneous Ranging Accuracy, achieved for each Galileo operational satellite and Single Frequency/Dual Frequency combinations. Projection of SISE is implemented at the nodes of a virtual grid, representing all user locations within the Navigation Service coverage area. Any signals carrying Navigation message information with Age of Time of Ephemeris beyond the validity period of 4 hours are filtered out, as per [OS-SDD] and explained in §5.3.

As shown in the following Figure 3 and Figure 4, the 95% metric applied to the Galileo Signal in Space Ranging Accuracy "for any space vehicle", over all satellites and frequency combinations, is:

- better than **0.50** [m] (Dual Frequency) and **0.70** [m] (Single Frequency) for individual space vehicles in April;
- better than **0.54** [m] (Dual Frequency) and **0.63** [m] (Single Frequency) for individual space vehicles in May;
- better than **0.78** [m] (Dual Frequency) and **0.83** [m] (Single Frequency) for individual space vehicles in June.

-

⁸ Ref.: [OS-SDD] , §3.5.1 (Table 14)

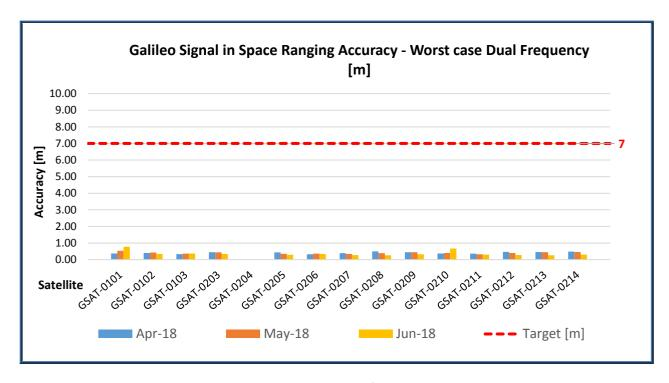


Figure 3: Monthly Galileo SIS Ranging Accuracy (95th percentile) "for any satellite", measured during reporting period for worst-case, Dual-Frequency (DF)

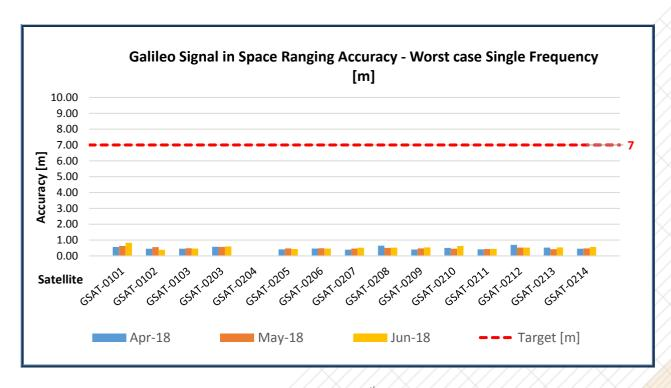


Figure 4: Monthly Galileo SIS Ranging Accuracy (95th percentile) "for any satellite", measured during the reporting period for worst-case, Single-Frequency (SF)

Compliance with [OS-SDD] the MPL is always achieved, a maximum threshold of **7** [m] ⁹ being specified for the monthly performance of each individual satellite.

Figure 5 depicts the average "over all satellites" (constellation mean). Again, the [OS-SDD] MPL target of **2** [m] is met by the Constellation average value.

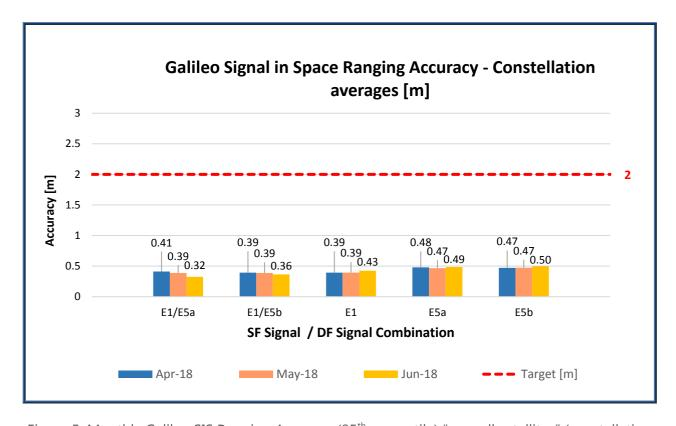


Figure 5: Monthly Galileo SIS Ranging Accuracy (95th percentile) "over all satellites" (constellation average), measured during the reporting period

⁹ Ref.: [OS-SDD] , §3.4.1 (Table 9)

4 UTC DISSEMINATION AND GGTO DETERMINATION PERFORMANCE

In this section of the report the following performance figures are provided:

- Availability of the Galileo Time Correlation Parameters;
- ♦ Accuracy of Galileo Time Correlation Parameters.

4.1 AVAILABILITY OF THE GALILEO TIME CORRELATION PARAMETERS

The Availability of the Galileo Universal Time Coordinated (UTC) Time Determination Service is defined as the percentage of time that the system provides at least one HEALTHY ⁵ ranging/timing Signal in Space above a minimum elevation angle of 5 degrees. Figure 6 provides the Worst User Location (WUL) Availability of the UTC Determination service, computed for a virtual grid of user positions over the service coverage area.

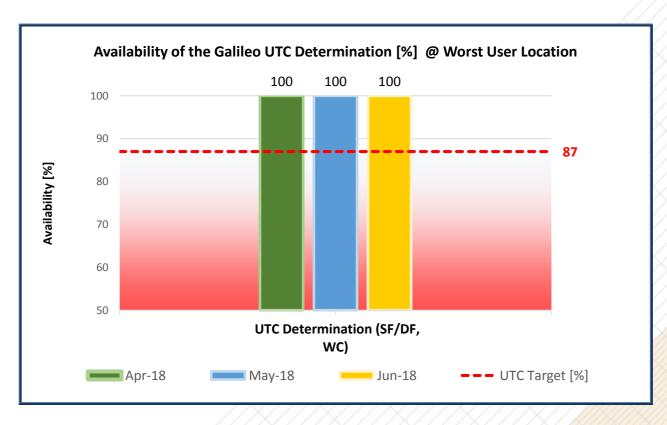


Figure 6: Monthly availability of the UTC Determination Service during the reporting period

The Availability of Galileo to GPS Time Offset (GGTO) Determination is the percentage of time that the system provides at least one non-dummy GGTO¹⁰ set of coefficients within the Navigation message, acquiring SiS from a space vehicle seen above a minimum elevation angle of 5 degrees. Figure 7 gives the availability of the GGTO Determination for Worst User Location (WUL), computed for a virtual grid of user positions over the service coverage area. Values are "annually normalised" by accumulating data over the previous 12 months.

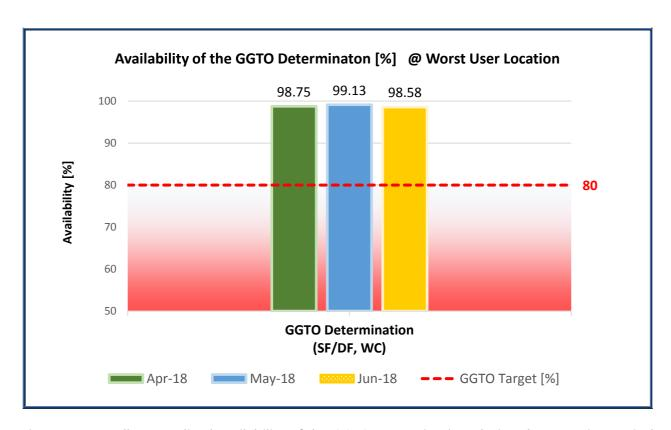


Figure 7: Annually normalised availability of the GGTO Determination, during the reporting period

Also the monthly (short term) availability of the Galileo UTC Determination Service always reached **100**% during the quarterly period.

The monthly (short-term) Galileo user GGTO Determination capability, which is not shown in the figures, was **100%** in April, **100**% in May and **90.09**% in June. Dummy coefficients were disseminated over 3 days, from June 13th @ 12:41, up June to 16th @ 13:52 (ref.: NAGUs <u>2018011</u> and <u>2018012</u>).

The MPL of 87% 11 specified by [OS-SDD] for long-term is fully achieved.

¹⁰ "Dummy" GGTO is defined in [OS-SDD] and in Galileo SiS ICD in terms of "all 1's" appearing in the GGTO parameters binary slot(s) carried by the Navigation message.

¹¹ Ref.: [OS-SDD], §3.5.4 (Table 17) and §3.6.1.2 (Table 19)

4.2 ACCURACY OF GALILEO TIME CORRELATION PARAMETERS

The Galileo Signal in Space *Universal Time Coordinated (UTC) Time Dissemination Accuracy* and the Galileo Signal in Space *Universal Time Coordinated (UTC) Frequency Dissemination Accuracy* are computed as the daily average error of the normalized time and frequency offset relative to UTC for a user equipped with a Standard Timing / Calibration Laboratory Receiver. ¹²

The *Galileo to GPS Time Offset (GGTO) Determination Accuracy* is computed as the daily average of the difference between the GST-GPS Time Offset computed using the Galileo navigation message and the true GST-GPS Time Offset.

Figure 8 shows the 95th percentile of the daily average of the UTC Dissemination Accuracy, observed and normalised over a period of 12 months.

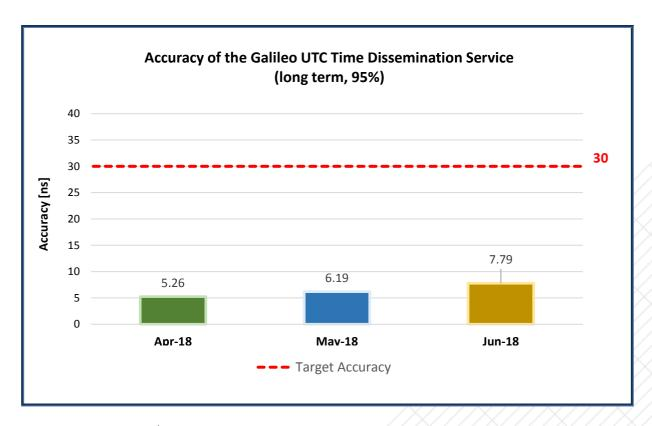


Figure 8: 95th Long-term 95% percentile of UTC Time Dissemination Accuracy

Figure 9 shows the 95th percentile of the daily average of the GGTO Determination Accuracy, normalised annually.

Note that the final UTC Determination Accuracy experienced by the user will also be affected by ranging errors, on top of the committed UTC Dissemination Accuracy

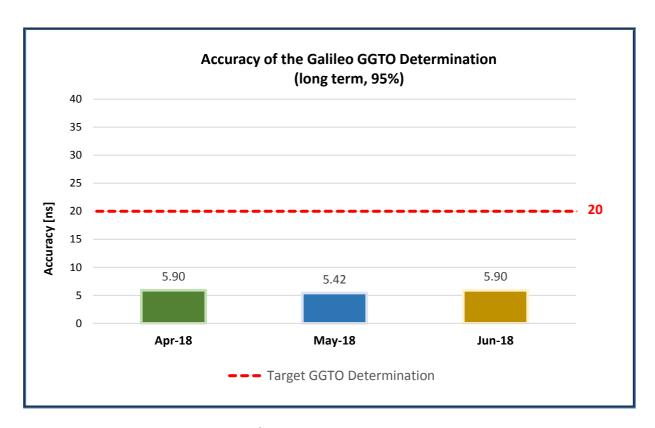


Figure 9: Long-term 95th percentile of GGTO Determination Accuracy

Figure 10 shows the 95th percentile of the UTC Frequency Dissemination Accuracy, computed accumulating measurement data over the past 12 months ¹³.

As seen in Figure 8 and Figure 9, the long term 95th percentile of UTC (Time) Dissemination Accuracy is not worse than **7.86** [ns]. The GGTO Determination Accuracy is less than or equal to **5.9** [ns]. These figures are both well within the [OS-SDD] Minimum Performance Level specifications of **30** [ns] and **20** [ns], respectively ¹⁴.

Regarding UTC Frequency Dissemination accuracy, Figure 10 shows that the measured 95th percentile value is at most around **2.0E–14**, which is an order of magnitude better than the [OS-SDD] MPL normalised annual ceiling of **3.0E–13** ¹⁵.

¹³ Long-term figures result from processing measurements accumulated since 2017

¹⁴ Ref.: [OS-SDD] , §3.4.3 (Table 12) and §3.6.1.2 (Table 18)

¹⁵ Ref.: [OS-SDD] , §3.4.4 (Table 13)

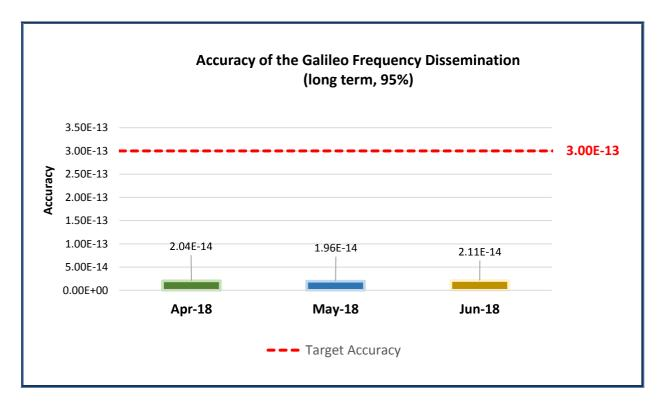


Figure 10: Long-term 95th percentile of UTC Frequency Dissemination Accuracy

5 GALILEO POSITIONING PERFORMANCE

In this section of the report the following performance figures are provided:

- Availability of Global Horizontal Dilution of precision (HDOP);
- Availability of Galileo Horizontal Positioning;
- ♦ Galileo measured Positioning Performance.

Note that the current version of the [OS-SDD] does not define specific MPLs for Galileo stand-alone positioning performance. Nevertheless, the target expectation is an availability of at least 50% ¹⁶.

5.1 AVAILABILITY OF GLOBAL HORIZONTAL DILUTION OF PRECISION (HDOP)

For 2D positioning ¹⁷, the *Availability of Global Horizontal Dilution of precision* (HDOP) is defined as the percentage of time that at least 3 Galileo satellites transmitting HEALTHY Galileo Open Service Signal in Space, above a minimum elevation angle of 5 degrees and satisfying a condition of HDOP less than or equal to 5, are in view from the user locations.

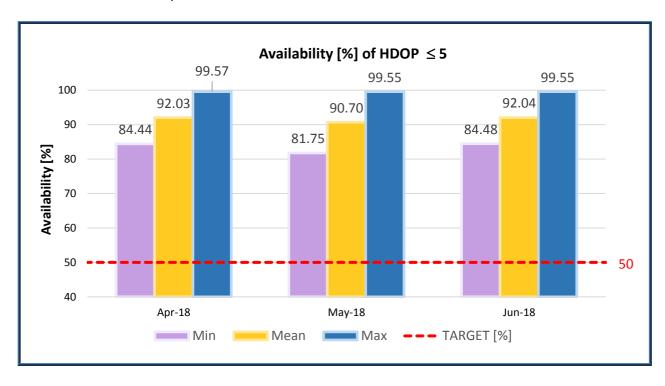


Figure 11: Availability of HDOP ≤ 5

-

¹⁶ Ref.: [OS-SDD] , §C.7.1 (Table 25) and §C.7.2 (Table 26)

Figure 11 above shows the monthly HDOP average availability computed for a grid of user locations within the service coverage area. The probability of achieving a standalone Galileo 2D positioning solution with favourable DOP, thus with good accuracy, was quite high over the whole world during the full quarter.

5.2 AVAILABILITY OF GALILEO HORIZONTAL POSITIONING

The *Availability of Galileo Horizontal Positioning* is defined as the percentage of time with a horizontal positioning error less than or equal to 10 [m], considering only HEALTHY ⁵ Galileo Open Signal in Space from satellites above a minimum elevation angle of 5 degrees and assuming a receiver operating in "altitude hold" mode. Horizontal Positioning assumes that Navigation Equations are to be solved in two dimensions ¹⁷.

Figure 12 shows the monthly average availability computed for a grid of user locations within the service coverage area, considering only system level contributions to the positioning error.

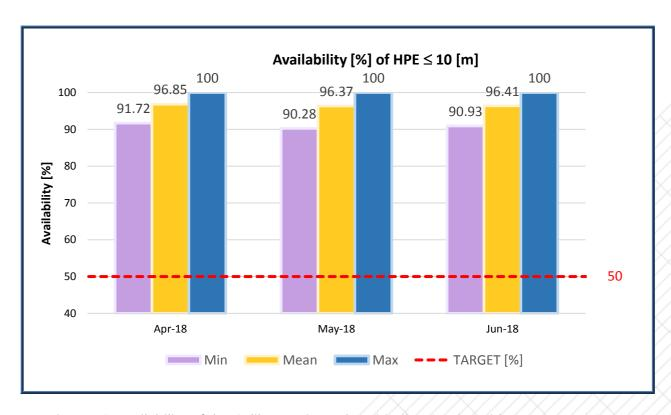


Figure 12: Availability of the Galileo Horizontal Positioning Service with Accuracy ≤ 10 [m]

¹⁷ E.g.: determining only user latitude and longitude, while the altitude over Earth ellipsoid is provided as input known *a priori*

5.3 GALILEO MEASURED POSITIONING PERFORMANCE

Although the Galileo FOC constellation is not yet complete and hence positioning is not yet declared as a Galileo Service, this section provides Navigation Sensor Error estimates as an indication of Galileo Navigation Positioning performance capabilities for a full (3D) solution of Navigation equations.

The following figures show the *Horizontal and Vertical Positioning Accuracy Performance* based on measurements collected over a number of test receivers, solving for user coordinates by following [OS-SDD] recommendations about SIS health status, "Age of toE" 18 and PDOP \leq 6.

To this aim it is recalled that, according to the [OS-SDD] directions, Navigation message coefficients with an "Age of toE" beyond 4 hours are no longer valid, so that ranging observables from the corresponding satellite and signal should not be used for positioning and/or time measurement purposes.

The horizontal axis is limited on each plot to a maximum error of 20 metres. Each figure reports also the number of samples exceeding a horizontal or vertical error larger than 20 [m].

¹⁸ Parameter "toE" (Time of Ephemeris) is disseminated in the Navigation message, as part of the Ephemeris Set. See [SIS-ICD], section 5.1.1

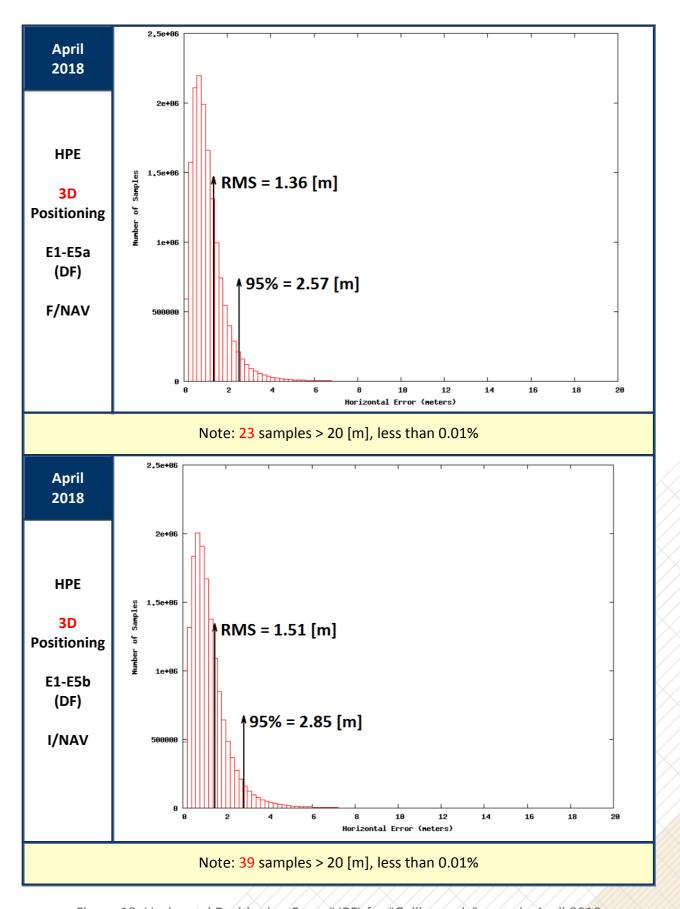


Figure 13: Horizontal Positioning Error (HPE) for "Galileo-only" users in April 2018

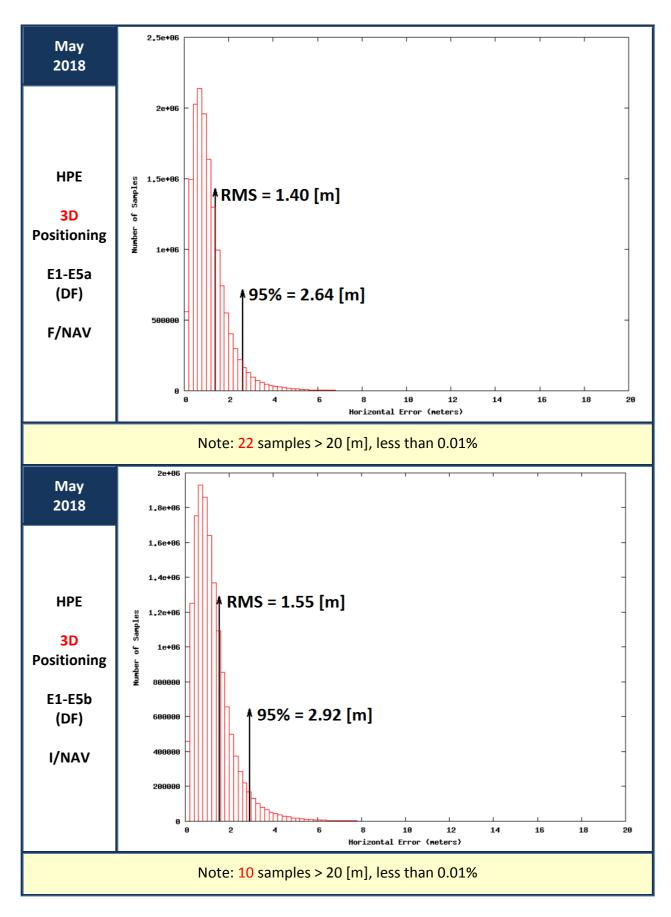


Figure 14: Horizontal Positioning Error (HPE) for "Galileo-only" users in May 2018

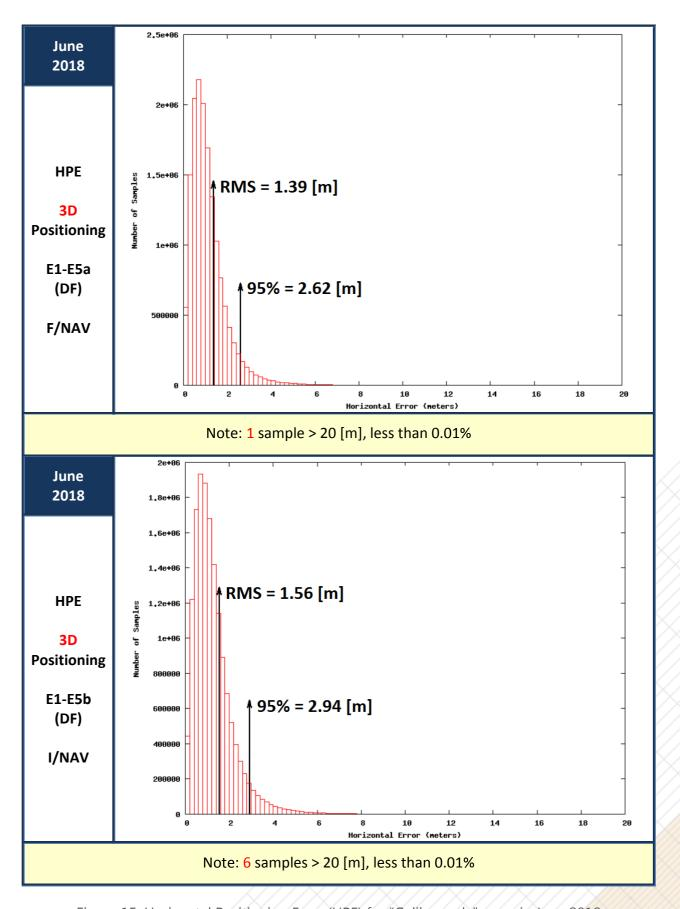


Figure 15: Horizontal Positioning Error (HPE) for "Galileo-only" users in June 2018

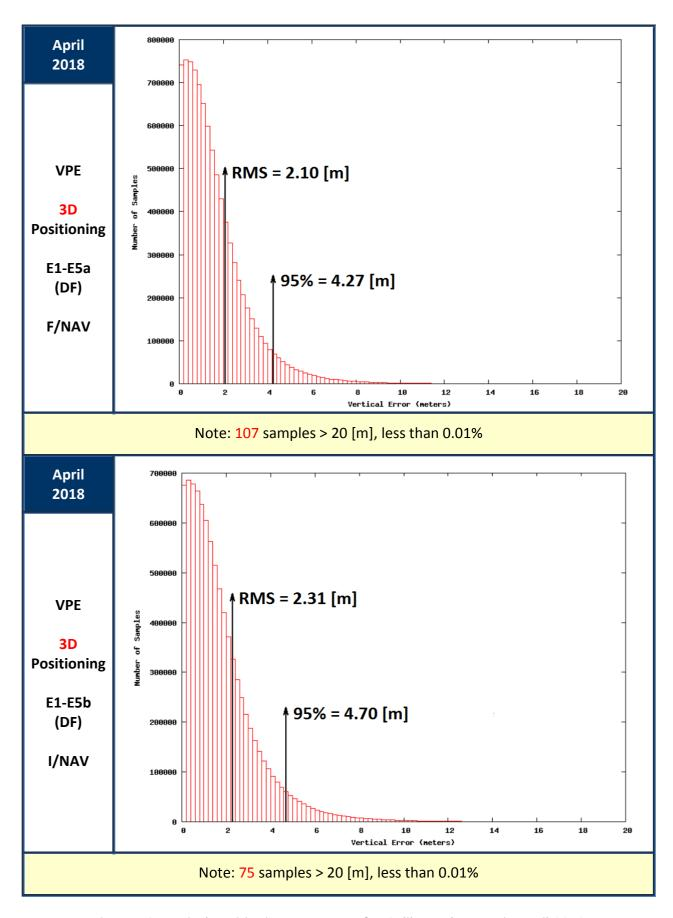


Figure 16: Vertical Positioning Error (VPE) for Galileo only users in April 2018

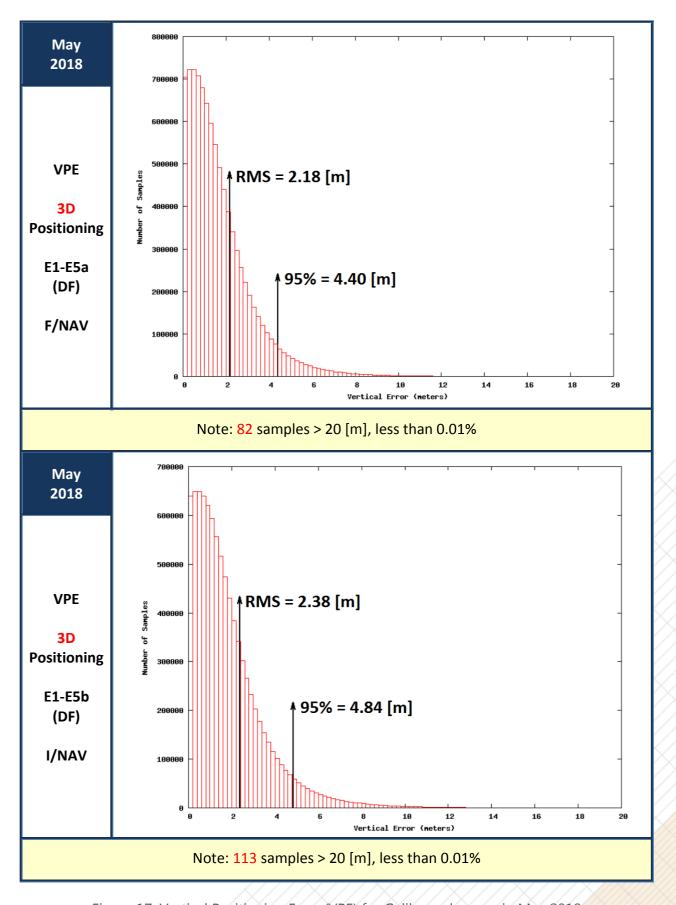


Figure 17: Vertical Positioning Error (VPE) for Galileo only users in May 2018

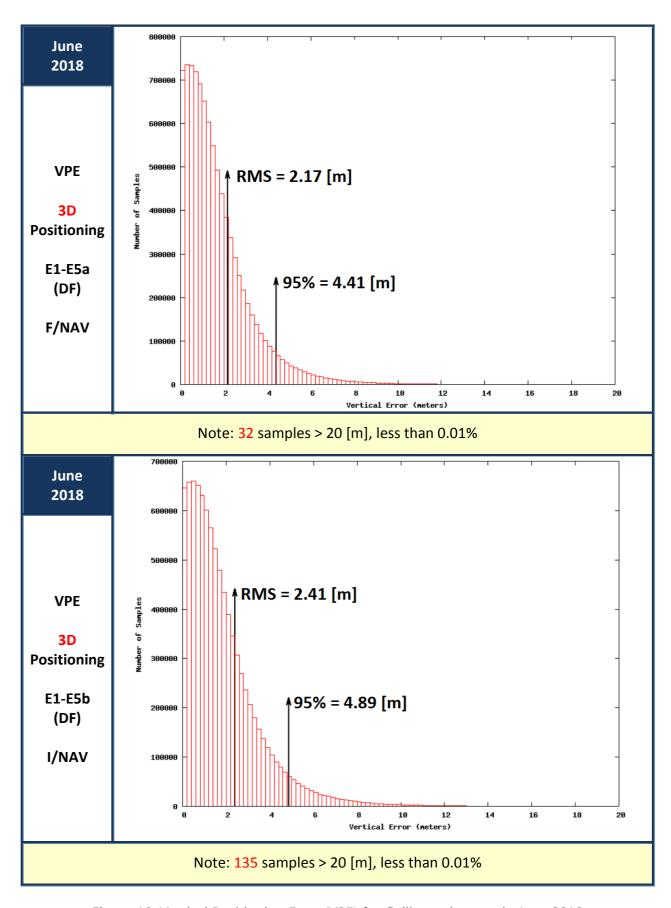


Figure 18: Vertical Positioning Error (VPE) for Galileo only users in June 2018

6 TIMELY PUBLICATION OF NOTICE ADVISORY TO GALILEO USERS (NAGUS)

The European GNSS Service Centre (GSC) is responsible for timely publication of Notice Advisory to Galileo Users (NAGU) messages on its web pages:



Table 5: GSC web pages for Galileo User Notifications (NAGUs)

During the reporting period, the target MPLs for publishing NAGUs have been met in all cases.

According to MPLs in the [OS-SDD], NAGUs related to Planned events need to be published at least **24** hours ¹⁹ before the event starts. For Unplanned events, the [OS-SDD] specifies a delay of up to **72** hours ¹⁹ from the detection of the unplanned event until a corresponding NAGU is issued.

No NAGUs issued in the period refer to unplanned events affecting the Space Segment.

The summary of NAGUs that have been published during the reporting period is as follows:

¹⁹ Ref.: [OS-SDD] , §3.7.1 (Table 20)

Month	Category	Reason for publishing	Notice Advisory ID	Categorisation	
April		No NAGUs have been published	d in April 2018		
May	PLN_OUTAGE	Announcement of GSAT-0101 (E11) unavailability, due to orbit correction manoeuvre, starting 08/05/2018 @ 04:29	<u>2018009</u>	Р	
	USABLE	Recovery of GSAT-0101 (E11) Navigation services usability, as of 20/05/2018 @ 16:10	<u>2018010</u>	U	
	GENERAL (TIMING UNP_UNUFN)	Declared unavailability for valid GGTO coefficients in broadcast, as of 13/06/2018 @ 12:41	<u>2018011</u>	U	
June	GENERAL (TIMING AVAILABLE)	Recovery of nominal GGTO coefficients delivery, as of 16/06/2018 @ 13:52	2018012	U	
NAGU Categorization for timeliness evaluation: "P" = as for Planned, "U" = as for Unplanned					

Table 6: NAGUs published during Quarter

7 REFERENCES

This section identifies the documents explicitly referenced in this Galileo Initial Open Service Public Performance Report.

[SIS-ICD]	European GNSS (Galileo) Open Service Signal-In-Space Interface Control Document
	(OS-SIS-ICD), Issue 1.3, European Union, December 2016
[]ONO]	Ionospheric Correction Algorithm for Galileo Single Frequency Users Issue 1.2

[IONO] Ionospheric Correction Algorithm for Galileo Single Frequency Users, Issue 1.2, European Union, September 2016

[OS-SDD] European GNSS (Galileo) Open Service Definition Document (OS-SDD), Issue 1.0, European Union, December 2016.

Previous documents are made available to users through the web portal of the European GNSS Service Centre (http://www.gsc-europa.eu/).

For an exhaustive description of the Minimum Performance Levels (MPLs), the reader is referred to the [OS-SDD]. Individual sections of the [OS-SDD] have been referenced throughout this report when referring to MPL target values.

8 LIST OF ACRONYMS

Acronym	Definition
DF	(Galileo OS) Dual Frequency combination (E1/E5a, E1/E5b)
DOP	Dilution of Precision
ECEF	Earth Centred, Earth Fixed frame coordinates
F/NAV	Navigation message provided by the E5a signal [SIS-ICD]
FOC	Full Operational Capability
GSA	European Global Navigation Satellite Systems Agency
GGTO	GST-GPS Time Offset
GMS	Galileo Mission Segment
GPS	Global Positioning System
G/S	Ground Segment
GSC	European GNSS Service Centre
GST	Galileo System Time
HDOP	Horizontal Dilution of Precision
HPE	Horizontal Positioning Error
ICD	Interface Control Document
I/NAV	Navigation message provided by the E1-B and E5b signals [SIS-ICD]
IS	(Galileo) Initial Services
MPL	Minimum Performance Level
NAGU	Notice Advisory to Galileo Users
OS	(Galileo Navigation) Open Service
PDOP	Position Dilution of Precision
SDD	Service Definition Document
SF	(Galileo OS) Single Frequency (E1, E5a, E5b)
SIS	Signal in Space
SISE	Signal In Space Error vector (4-dimensional)
toE	Time of Ephemeris
UTC	Universal Time Coordinated
VPE	Vertical Positioning Error
WUL	Worst User Location

End of Document



European GNSS Service Centre: https://www.gsc-europa.eu/