





EUROPEAN GNSS (GALILEO)

# **SAR SERVICE**

QUARTERLY PERFORMANCE REPORT

JULY - SEPTEMBER 2023

#### Copyright © European Union, 2023

This document and the information contained in it is subject to applicable copyright and other intellectual property rights under the laws of the Belgium and other states. This document and information contained in this document may be excerpted, copied, printed, republished, made available to the public by wire or wireless means and/or otherwise provided to third parties only under the condition that the source and copyright owner is clearly stated as follows: "Source: Galileo Enhanced Services - SAR Performance Report July - September 2023 © European Union, 2023". If you do republish we would be grateful if you link back to the EUSPA website <a href="www.euspa.europa.eu">www.euspa.europa.eu</a>. No part of this document, including any part of the information contained therein, in whichever format, whether digital or otherwise, may be altered, edited or changed without prior express and written permission of the European Union, to be requested via the EUSPA, to be requested via <a href="https://www.euspa.europa.eu/contact-us">https://www.euspa.europa.eu/contact-us</a>, clearly stating the element (document and/or information) and term of use requested. For reproduction or use of photos and any other artistic material, permission may have to be sought directly from the copyright holder.

The designations employed, the representation of the materials and the views expressed by authors, editors, or expert groups, other EU agencies and/or their staff members or other third parties, do not necessarily represent the opinions or the stated policy of either EUSPA or the European Union. The mention of specific companies or of certain manufacturers' products does not imply that they are endorsed or recommended by the EUSPA or the European Union in preference to others of a similar nature that are not mentioned. Errors and omissions excepted, the names of proprietary products and copyright holders are distinguished by initial capital letters.

Without prejudice to the terms and conditions of the Galileo SAR Service available here <a href="https://www.gsc-europa.eu/sites/default/files/sites/all/files/Galileo-SAR-SDD.pdf">https://www.gsc-europa.eu/sites/default/files/sites/all/files/Galileo-SAR-SDD.pdf</a>, the content of this report provides the characterisation of the Galileo SAR Service performance during the reported period using the various means and tools available at the EUSPA, and is deemed correct. Notwithstanding, the EUSPA and the European Union do not assume any responsibility or liability derived from the accuracy of the data contained therein to the extent permitted by the applicable law.

Should you become aware of any breach of the above terms of use, please notify the EUSPA immediately, through the above-mentioned contact site. Any breach of these terms of use may be subject to legal proceedings, seeking monetary damages and/or an injunction to stop the unlawful use of the document and/or any information contained therein.

The above terms of use shall be governed by the EU law and the national substantive law of Belgium. The courts of Brussels shall have jurisdiction to give judgement for any claims arising out of these terms of use.

By downloading, forwarding, and/or copying this document or any parts thereof, in whichever format, whether digital or otherwise, the user acknowledges and accepts the above terms of use as applicable to him/her.

## **TABLE OF CONTENTS**

| 1 | . INT | RODUCTION                                      | 1  |
|---|-------|--|----|
| 2 | e EXE | CUTIVE SUMMARY                                 | 4  |
| 3 | SAI   | R/GALILEO FORWARD LINK SERVICE PERFORMANCE     | 8  |
|   | 3.1   | FORWARD LINK SERVICE AVAILABILITY              | 8  |
|   | 3.2   | EUROPEAN MEOLUT FACILITY AVAILABILITY          | 9  |
|   | 3.3   | DETECTION PERFOMANCE                           | 12 |
|   | 3.4   | LOCATION PERFORMANCE                           | 13 |
|   | 3.4.1 | LOCATION PROBABILITY                           | 13 |
|   | 3.4.2 | LOCATION ACCURACY                              | 15 |
| 4 | RET   | TURN LINK SERVICE PERFORMANCE                  | 17 |
|   | 4.1   | RETURN LINK SERVICE AVAILABILITY               | 17 |
|   | 4.2   | RLM DELIVERY LATENCY AND RECEPTION PROBABILITY | 18 |
|   | 4.2.1 | DELIVERY LATENCY                               | 18 |
|   | 4.2.2 | RECEPTION PROBABILITY                          | 18 |
| 5 | SAI   | R/GALILEO SPACE SEGMENT AVAILABILITY           | 19 |
| 6 | S SUI | PPLEMENTARY METRICS                            | 20 |
|   | 6.1   | LOCATION ACCURACY PERFORMANCE WITHIN 2KM       | 20 |
|   | 6.2   | SAR/GALILEO SERVER AVAILABILITY                | 21 |
| 7 | ' REF | ERENCES  | 22 |
| ç | 110   | T OF ACRONYMS                                  | 22 |

## LIST OF FIGURES

| Figure 1: Forward Link Service Availability – Monthly and Long-term TrendTrend                       | . 8 |
|--|-----|
| Figure 2: MPL per MEOLUT Facility Availability of "Nominal" Mode (in %)                              | . 9 |
| Figure 3: Monthly MEOLUT Facility Availability of "Nominal" mode, not normalised (in %)              | 10  |
| igure 4: MPL Per MEOLUT Facility Availability of "Nominal or Degraded" mode (in %)                   | 11  |
| Figure 5: Monthly MEOLUT Facility Availability of "Nominal or Degraded" mode, not normalised (<br>%) |     |
| Figure 6: Per Reference Beacon Valid Message Detection Probability (in %)                            | 12  |
| Figure 7: Per Reference Beacon Single-Burst Location Probability (in %)                              | 13  |
| Figure 8: Per Reference Beacon Multi-Burst Location Probability (in %)                               | 14  |
| igure 9: Per Reference Beacon Probability of five-kilometre Accuracy in Single-Burst (in %)          | 15  |
| igure 10: Per Reference Beacon Probability of five-kilometre Accuracy in Multi-Burst (in %)          | 16  |
| Figure 11: Return Link Service Availability – monthly and long-term Trend                            | 17  |
| Figure 12: Per Reference Beacon Probability of two-kilometre Accuracy in Multi-Burst (in %)          | 20  |

## LIST OF TABLES

| Table 1: Galileo Reported Constellation Information for the SAR/Galileo Service | 2  |
|---|----|
| Table 2: GSC Main Information Web pages About Galileo Status                    | 3  |
| Table 3a: MPL Fulfilment Status Dashboard – Detection and Localisation          |    |
| Table 3b: MPL Fulfilment Status Dashboard - Availability                        | 5  |
| Table 3c: Dashboards Legend Colour Code   | 6  |
| Table 4: EU MEOLUTs Availability: MPL and short-term (monthly) Values           |    |
| Table 5: Return Link Service Monthly Delivery Latency within 15 min             | 18 |
| Table 6: Return Link Service Monthly Reception Probability                      | 18 |
| Table 7: SAR/Galileo Orbit Data Server Monthly Availability                     | 21 |

### 1 INTRODUCTION

This document is the *Galileo Enhanced Service Search and Rescue Service (SAR/GALILEO) Public Performance Report* for the period of July, August and September 2023. Following the declaration of the SAR/Galileo Enhanced Services in January 2020, issue 2.0 of [SAR-SDD] was published and is the reference document for the present performance report.

This document reports on the following performance parameters, with respect to their Minimum Performance Levels (MPLs) declared in the [SAR-SDD]:

- ♦ Forward Link Service, Detection and Location Performance;
- ♦ Return Link Service, RLM Delivery Latency and Reception Probability Performance;
- ♦ European MEOLUT and Space Segment Availability Performance.

The document comprises the following sections:

- **Section 1**: is an introduction to this report. It includes the status of Galileo constellation for the Search and Rescue Service over the quarterly reported period.
- Section 2: Provides an executive summary of the achieved performance. Details are reported in the following chapters.
- Section 3: Provides the detailed performance for the SAR/Galileo Forward Link Service.
- Section 4: Provides the detailed performance of the SAR/Galileo Return Link Service.
- Section 5: Provides the detailed performance for the SAR/Galileo Space Segment infrastructure availability.
- Section 6: Provides supplementary performance metrics of interest, not subject to MPL.
- Section 7: Lists the reference documents.
- Section 8: Defines the acronyms and abbreviations used in the document.

Table 1 provides the status of the relevant SAR/Galileo space constellation, for which the performance data has been derived for the reported period. Forward Link Service (FLS) and Return Link Service (RLS) columns in the table show availability of SAR services for each Galileo satellite.

Table 1: Galileo Reported Constellation Information for the SAR/Galileo Service

|          |                  |              | COSPAS-   | Availabi     | lity for SAR |
|----------|------------------|--------------|-----------|--------------|--------------|
| ID       | PRN              | Orbit slot   | SARSAT ID | FLS          | RLS          |
| GSAT0101 | E11              | B05          | -         |              |              |
| GSAT0102 | E12              | В06          | -         |              |              |
| GSAT0103 | E19              | C04          | 419       |              | Ø            |
| GSAT0104 | E20              | C14          | 420       |              |              |
| GSAT0201 | E18              | Not-nominal1 | 418       |              | Ø            |
| GSAT0202 | E14              | Not-nominal2 | 414       |              | Ø            |
| GSAT0203 | E26              | B08          | 426       |              | Ø            |
| GSAT0205 | E24              | A08          | 424       |              | Ø            |
| GSAT0206 | E30              | A05          | 430       | $\square$    |              |
| GSAT0207 | E07              | C06          | 407       | $\square$    |              |
| GSAT0208 | E08              | C07          | 408       | $\square$    |              |
| GSAT0209 | E09              | C02          | 409       | $\square$    |              |
| GSAT0210 | E01 <sup>3</sup> | A02          | 401       | ☑            | ✓            |
| GSAT0211 | E02              | A06          | 402       | $\checkmark$ |              |
| GSAT0212 | E03              | C08          | 403       | $\checkmark$ |              |
| GSAT0213 | E04              | C03          | 404       | $\square$    | V            |
| GSAT0214 | E05              | C01          | 405       |              | Ø            |
| GSAT0215 | E21              | A03          | 421       |              | Ø            |
| GSAT0216 | E25              | A07          | 425       |              | Ø            |
| GSAT0217 | E27              | A04          | 427       | $\checkmark$ |              |
| GSAT0218 | E31              | A01          | 431       | $\checkmark$ | Ø            |
| GSAT0219 | E36              | B04          | 436       |              | ◩            |
| GSAT0220 | E13              | B01          | 413       |              | Ø            |
| GSAT0221 | E15              | B02          | 415       |              | Ø            |
| GSAT0222 | E33              | B07          | 433       | ☑            | Ø            |
| GSAT0223 | E34              | В03          | 434       | ☑            | Ø            |
| GSAT0224 | E10              | B15          | 410       | Ø            |              |

<sup>&</sup>lt;sup>1</sup> Although Galileo satellite GSAT-0201 is located in an eccentric orbit, it has been declared operational for the SAR/Galileo Services.

<sup>&</sup>lt;sup>2</sup> Although Galileo satellite GSAT-0202 is located in an eccentric orbit, it has been declared operational for the SAR/Galileo Services

<sup>&</sup>lt;sup>3</sup> GSAT0210 was removed from the active constellation until further notice, since 05.09.2023 (ref. NAGU 2023048)

For the most up-to-date information, please refer to the European GNSS Service Centre (GSC) Web pages listed in Table 2.

Table 2: GSC Main Information Web pages About Galileo Status

| GNSS Service Centre Web Resources                           |  |  |  |  |  |  |
|---|--|--|--|--|--|--|
| SAR Galileo Constellation                                   | https://www.gsc-europa.eu/system-service-status/sar-information/sargalileo-satellites-information        |  |  |  |  |  |
| Information   | https://www.gsc-europa.eu/system-service-status/sar-information  |  |  |  |  |  |
| Reference and Calibration Beacon<br>Information             | https://www.gsc-europa.eu/system-service-status/sar-information/sargalileo-reference-calibration-beacons |  |  |  |  |  |
| Reference Constellation Orbital and<br>Technical Parameters | www.gsc-europa.eu/system-service-status/orbital-and-technical-<br>parameters                             |  |  |  |  |  |
| Incident Reporting  | www.gsc-europa.eu/helpdesk (Report a Galileo Incident)   |  |  |  |  |  |
| Interactive support to users                                | www.gsc-europa.eu/helpdesk (Raise your questions)  |  |  |  |  |  |
| Operational Notifications                                   | https://www.gsc-europa.eu/system-service-status/sar-<br>information/sargalileo-operational-notifications |  |  |  |  |  |

Note that the Galileo Help Desk allows close interaction with users, both to support the exploitation of Galileo services and collect relevant information on signal performance as observed by the users.

Finally, GSC provides an important service which consists in the provision of detailed orbit data for the Galileo satellites on a server accessible to the SAR community. Access to this server can be requested via the Galileo Help Desk.

### 2 EXECUTIVE SUMMARY

During the reported period, the measured SAR/Galileo Service performance figures exceeded the Minimum Performance Level (MPL) targets specified in the [SAR-SDD] with significant margins except for:

- SART availability of GSAT0210, which was not providing navigation since end of April until it was removed from active service provision, on September 5<sup>th</sup>. Thus, its impact on SART availability is accounted for only until August.
- MASPALOMAS EU MEOLUT facility availability in "Nominal" and "Nominal or Degraded" modes for the whole reporting period, due to the planned technical refresh activity which took place in February 2023.
- LARNACA EU MEOLUT facility in "Nominal" mode for the whole reporting period due, to the planned technical refresh activity which took place in along April and May.
- SPITSBERGEN EU MEOLUT facility availability in "Nominal" and "Nominal or Degraded" modes for the whole reporting period, again due to a planned technical refresh activity which took place in July.

The following dashboards (Table 3a and Table 3b) summarise the compliance with the MPLs, using the colour coding defined in the subsequent legend Table 3c.

Table 3a: MPL Fulfilment Status Dashboard – Detection and Localisation

|                               |                        | 2023         |                              |            |
|-------------------------------|------------------------|--------------|------------------------------|------------|
| SAR MPLs                      | target value           | Jul.         | Aug.                         | Sep        |
| detection (probability), in % |                        |              |                              | -/         |
| Valid                         |                        |              |                              |            |
| GAL-EU1 – Toulouse            | ≥ 99                   |              |                              | //=        |
| GAL-EU2 – Spitsbergen         |                        |              | _/ <b>!</b> </td <td>//</td> | //         |
| GAL-EU3 – Santa Maria         |                        | /            |                              | <∕•        |
| GAL-EU4 – Maspalomas          |                        | - <b>F</b> / | //•//                        | <b>∕</b> • |
| GAL-EU5 – Larnaca             |                        |              |                              |            |
| localisation (quality), in %  |                        |              |                              |            |
| 5 km [1–12 B]                 | ///                    | $\times$     |                              |            |
| GAL-EU1 – Toulouse            | ≥ 95                   |              |                              |            |
| GAL-EU2 – Spitsbergen         |                        | /=/          | $\mathbf{x}$                 |            |
| GAL-EU3 – Santa Maria         |                        | //•//        | / <b>T</b> /                 | /-         |
| GAL-EU4 – Maspalomas          |                        | X.·          | / <b>=</b> ×                 | $\nearrow$ |
| GAL-EU5 – Larnaca             |                        |              | <u>/ • / </u>                |            |
| 5 km [SB]                     | $\times /// \times //$ |              |                              |            |
| GAL-EU1 – Toulouse            | ////≥90//              |              |                              |            |
| GAL-EU2 – Spitsbergen         |                        | X 🕶 /        |                              |            |
| GAL-EU3 – Santa Maria         |                        | /\•/         | / <b>=</b> /                 | ×,•        |
| GAL-EU4 – Maspalomas          |                        | / <b>=</b> × | /=/                          | /•         |
| GAL-EU5 – Larnaca             | $\times///\times/$     | //=/         |                              | /-         |
| X///X//                       | /                      | ///          | 73/7                         |            |

|                       |              | 2023 |      |      |
|-----------------------|--------------|------|------|------|
| AR MPLs               | target value | Jul. | Aug. | Sep. |
| L.Prob.[SB]           |              |      |      |      |
| GAL-EU1 – Toulouse    | ≥ 90         |      |      |      |
| GAL-EU2 – Spitsbergen |              |      |      |      |
| GAL-EU3 – Santa Maria |              |      |      |      |
| GAL-EU4 – Maspalomas  |              |      |      |      |
| GAL-EU5 – Larnaca     |              |      |      |      |
| L.Prob.[1–12 B]       |              |      |      |      |
| GAL-EU1 – Toulouse    | ≥ 98         |      |      |      |
| GAL-EU2 – Spitsbergen |              |      |      |      |
| GAL-EU3 – Santa Maria |              |      |      |      |
| GAL-EU4 – Maspalomas  |              |      |      |      |
| GAL-EU5 – Larnaca     |              |      |      |      |

Table 3b: MPL Fulfilment Status Dashboard - Availability

|                   |                   |              | 2023 |     |     |
|-------------------|-------------------|--------------|------|-----|-----|
| SAR MPLs          |                   | target value | Jul. | Aug | Sep |
| SAR transponder a | vailability, in % |              |      |     |     |
| GSAT0103          | E19               | ≥ 95         |      |     |     |
| GSAT0104          | E20               |              |      |     |     |
| GSAT0201          | E18               |              |      |     |     |
| GSAT0202          | E14               |              |      |     |     |
| GSAT0203          | E26               |              |      |     |     |
| GSAT0205          | E24               |              |      |     |     |
| GSAT0206          | E30               |              |      |     |     |
| GSAT0207          | E07               |              |      |     |     |
| GSAT0208          | E08               |              |      |     |     |
| GSAT0209          | E09               |              |      |     |     |
| GSAT0210          | E01               |              |      |     |     |
| GSAT0211          | E02               |              |      |     |     |
| GSAT0212          | E03               |              |      |     |     |
| GSAT0213          | E04               |              |      |     |     |
| GSAT0214          | E05               |              |      |     |     |
| GSAT0215          | E21               |              |      |     |     |
| GSAT0216          | E25               |              |      |     |     |
| GSAT0217          | E27               |              |      |     |     |
| GSAT0218          | E31               |              |      |     |     |
| GSAT0219          | E36               |              |      |     |     |
| GSAT0220          | E13               |              |      |     |     |
| GSAT0221          | E15               |              |      |     |     |
| GSAT0222          | E33               |              |      |     |     |
| GSAT0223          | E34               |              |      |     |     |
| GSAT0224          | E10               |              |      |     |     |

|                                       |              | 2023 |     |      |
|---------------------------------------|--------------|------|-----|------|
| SAR MPLs                              | target value | Jul. | Aug | Sep. |
| SAR ground segment availability, in % |              |      |     |      |
| MEOLUT "Nominal" mode                 |              |      |     |      |
| Larnaca                               | ≥ 95         |      |     |      |
| Maspalomas                            |              |      |     |      |
| Spitsbergen                           |              |      |     |      |
| MEOLUT "Nominal or Degraded" mod      | le           |      |     |      |
| Larnaca                               | ≥ 97.5       |      |     |      |
| Maspalomas                            |              |      |     |      |
| Spitsbergen                           |              |      |     |      |
| SAR service availability, in %        |              |      |     |      |
| forward link service                  | ≥ 99         |      |     |      |
| return link service                   | ≥ 95         |      |     |      |
| RLM delivery latency < 15 min         | ≥ 99         |      |     |      |
| RLM reception probability, in %       | ≥ 99         |      |     |      |

Table 3c: Dashboards Legend Colour Code

| Legend colour | Interpretation   |
|---------------|--|
|               | target value for MPL is fulfilled  |
|               | target value for MPL is not fulfilled and measurement is less than 10% away from required target |
| •             | target value for MPL is not fulfilled and measurement is more than 10% away from required target |

The SAR/Galileo Forward Link and Return Link Service MPLs are computed based on the five SAR/Galileo Reference Beacons (REFBE) located in the SAR/Galileo Coverage area (SGC) defined in the [SAR-SDD].

The Availability of the SAR/Galileo Forward Link Service met the MPL target set to 99% during the reporting period, with an annually normalised value of 99.90% over the whole reporting period.

The Availability of the SAR/Galileo European MEOLUT Facilities during the reporting period was significantly impacted by planned technical upgrades. Only Larnaca EU MEOLUT in "Nominal or Degraded" mode satisfied the MPL target of 97.5% over the quarter, while the other two EU MEOLUTs did not: not in "Nominal", nor in "Nominal or Degraded" operating conditions. However, this is mainly due to the computation strategy for the MPLs, as the monthly (not normalised) availability figures for the MEOLUT equipment was in line with MPL targets over August and September (for all of them), while in July only Spitsbergen EU MEOLUT did not achieve the prescribed availability, due to the already cited planned technical refresh activities.

More precisely, EU MEOLUT availability figures are as reported in the following Table 4:

Table 4: EU MEOLUTs Availability: MPL and short-term (monthly) Values

|                               |          |      |                            | 2    | 023                        |      |                            |  |
|-------------------------------|----------|------|----------------------------|------|----------------------------|------|----------------------------|--|
| SAR MPLs                      | target   | J    | lul.                       | P    | Aug                        | S    | Sep.                       |  |
| SAR ground segment availabili | ty, in % |      |                            |      |                            |      |                            |  |
| MEOLUT "Nominal" mode         |          | MPL  | monthly<br>(short<br>term) | MPL  | monthly<br>(short<br>term) | MPL  | monthly<br>(short<br>term) |  |
| Larnaca                       | ≥ 95     | 94.0 | 99.7                       | 94.1 | 99.5                       | 94.1 | 99.7                       |  |
| Maspalomas                    |          | 90.5 | 99.2                       | 90.5 | 99.9                       | 92.5 | 99.2                       |  |
| Spitsbergen                   |          | 92.2 | 50.0                       | 92.0 | 95.7                       | 92.1 | 99.5                       |  |
| MEOLUT "Nominal or Degra      | aded"    |      |                            |      |                            |      |                            |  |
| Larnaca                       | ≥ 97.5   | 97.6 | 99.9                       | 97.6 | 99.8                       | 97.6 | 99.9                       |  |
| Maspalomas                    |          | 97.0 | 99.5                       | 97.0 | 99.9                       | 97.0 | 99.7                       |  |
| Spitsbergen                   |          | 96.5 | 63.3                       | 96.6 | 99.8                       | 96.6 | 99.9                       |  |

The **Performance of the Detection Service** is above expectations, with monthly values of a valid message detection probability after a single transmitted burst of **100%** every month of the reported period for all sites, with the exception of GAL-EU1 (Toulouse) in August (**99.9%**), while the MPL target is 99%.

The **Performance of Location Probability** achieved excellent values with monthly values above  $\geq$  **99.7%** for single-burst, where the MPL target is 90%, and  $\geq$  **99.9%** after twelve transmitted bursts (multi-burst), where the MPL target is 98%.

The Performance of Location Accuracy within 5 km exceeds the targets with monthly values  $\geq$  95.7% for single-burst and  $\geq$  99.9% for multi-burst transmission, while the MPL targets are 90% and 95% respectively.

The Availability of the SAR/Galileo Return Link Service was  $\geq$  99.83% every month of the reported period for an MPL target set to 95%.

The RLM Delivery Latency within 15 min was  $\geq$  99.45% every month of the reported period, for an MPL target set to 99%.

The **RLM Reception Probability** was  $\geq$  **99.68%** every month of the reported period for an MPL target set to 99%.

Except for the specific case of GSAT0210 (due to multiple events affecting also the navigation provision), the **Availability of the SAR Transponders** achieved excellent levels of performance, with satellite long-term availability above the MPL target of 95% for all the SAR transponders,.

## 3 SAR/GALILEO FORWARD LINK SERVICE PERFORMANCE

This section reports the following detailed performance figures for the SAR/Galileo Forward Link Service:

- ♦ Service availability in section 3.1
- ♦ European MEOLUT facility availability in section 3.2
- ♦ Detection Probability in section 3.3
- ♦ Location Probability in section 3.4.1
- ♦ Location Accuracy in section 3.4.2

#### 3.1 FORWARD LINK SERVICE AVAILABILITY

The MPL for the Forward Link Service (FLS) availability is defined in the [SAR-SDD] <sup>4</sup>. The Forward Link Service availability MPL is defined over a period of twelve months (long-term), with a sliding window moving one month ahead every month. However,

Figure 1 also report the short term (monthly) FLS availability to show the overall performance trend over time.

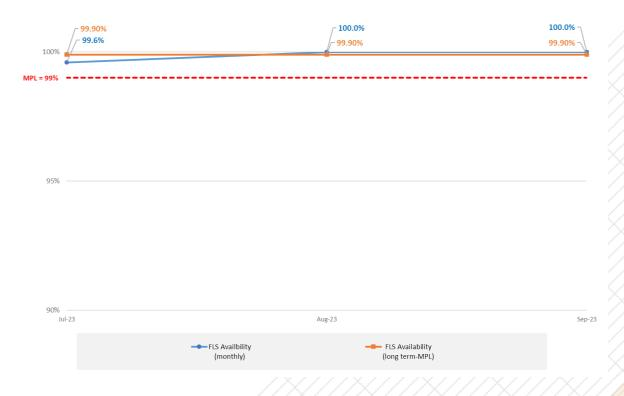


Figure 1: Forward Link Service Availability - Monthly and Long-term Trend

<sup>&</sup>lt;sup>4</sup> Ref.: [SAR-SDD], §5.1.1 (Table 9)

During the reported period, the monthly (short-term) FLS availability was **99.6%** for July and **100%** for August and September. The normalised value was **99.90%** every month, compliant with the MPL target of 99% defined over twelve months.

#### 3.2 EUROPEAN MEOLUT FACILITY AVAILABILITY

The MPLs for the availability of the SAR/Galileo European MEOLUT facility are defined in the [SAR-SDD] <sup>5</sup> over a period of twelve months (long-term), with a sliding window moving one month ahead every month.

Figure 3 and Figure 5 also report the short term (monthly) EU MEOLUT local facility availability to show the performance trend over time.

During the reported period, all three EU MEOLUT facilities show a long-term (annually normalised) availability performance "Nominal" mode not compliant with the MPL target specified at 95%, achieving values  $\geq$  90.5% in July and August, while  $\geq$  92.1% in September.



Figure 2: MPL per MEOLUT Facility Availability of "Nominal" Mode (in %)

<sup>&</sup>lt;sup>5</sup> Ref.: [SAR-SDD], §5.1.2 (Table 10)

As already pointed out, this is only due to planned technical refresh activities that took place in February 2023 (Maspalomas EU MLT), along April and May (Larnaca EU MLT), and in July (Spitsbergen EU MLT).

Figure 3 provides EU MELOUT facility availability in "Nominal" mode but not normalised; as such, this performance measure is not subject to an MPL target and is provided for information.

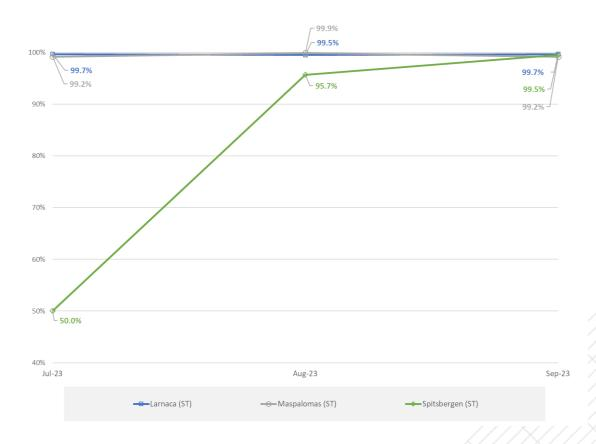


Figure 3: Monthly MEOLUT Facility Availability of "Nominal" mode, not normalised (in %)

The availability of EU MEOLUTS in "Nominal or Degraded" mode is reported in Figure 4; MPLs correspond again to long-term normalised values, obtained per each EU MEOLUT facility during the last twelve months of service.

MPL value slightly exceeds the 97.5%. target only for Larnaca EU MLT; in the case of Maspalomas and Spitsbergen EU MEOLUT facilities, values are  $\geq$  96.5% in July and  $\geq$  96.6% in September. Root cause for low availability figures is the same already illustrated in the case of previous graphics.

Figure 5 provides EU MELOUT facility availability of "Nominal or Degraded" mode but not normalised; as such, this performance measure is not subject to an MPL target and is provided for information:



Figure 4: MPL Per MEOLUT Facility Availability of "Nominal or Degraded" mode (in %)

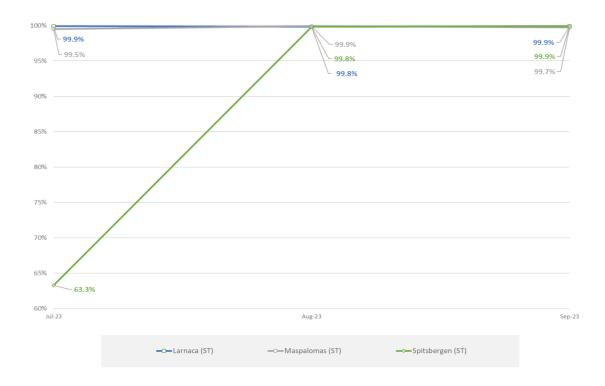


Figure 5: Monthly MEOLUT Facility Availability of "Nominal or Degraded" mode, not normalised (in %)

#### 3.3 DETECTION PERFOMANCE

The detection probability performance is computed for each Reference Beacon as the valid message detection probability after 1 transmitted burst. The detailed computation process for this performance parameter is described in the [SAR-SDD]. The MPL target specified at 99% <sup>6</sup> is valid whether the SAR/Galileo MEOLUT Facilities are in "Nominal or Degraded" mode.

Figure 6 shows the monthly valid message detection probability for each Reference Beacon which an excellent performance  $\geq$  99.9% every month during the reported period.

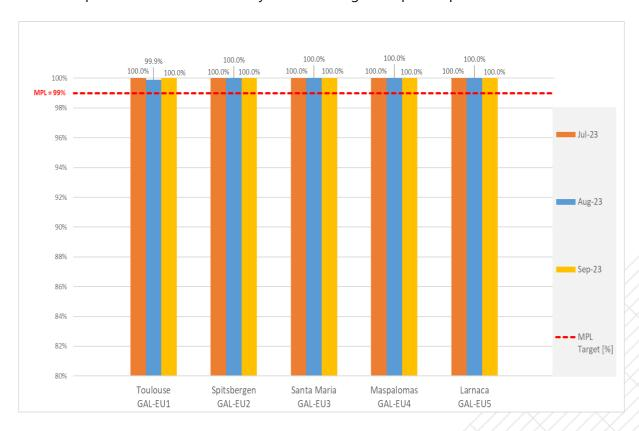


Figure 6: Per Reference Beacon Valid Message Detection Probability (in %)

<sup>&</sup>lt;sup>6</sup> Ref.: [SAR-SDD], §5.1.3 (Table 11)

#### 3.4 LOCATION PERFORMANCE

#### 3.4.1 LOCATION PROBABILITY

The location probability performance is computed for each Reference Beacon after 1 transmitted burst (single-burst) and after 12 transmitted bursts (multi-burst). The detailed computation process for this performance parameter is described in the [SAR-SDD] and the MPL target specified at 90% <sup>7</sup> in single-burst and 98% in multi-burst are valid when the SAR/Galileo MEOLUT Facilities are operating in "Nominal" mode.

Figure 7 shows the monthly single-burst location probability which achieved performance  $\geq$  99.9% every month during the reported period.

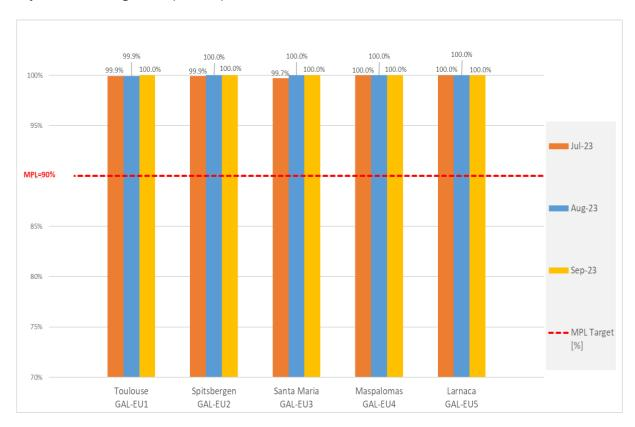


Figure 7: Per Reference Beacon Single-Burst Location Probability (in %)

Figure 8 shows the monthly multi-burst location probability which meets the defined MPL of 98% for each of the SAR/Galileo Reference Beacons, with a performance of  $\geq$  99.9% for each beacon and month of the reporting period.

<sup>&</sup>lt;sup>7</sup> Ref.: [SAR-SDD], §5.1.4 (Table 12)

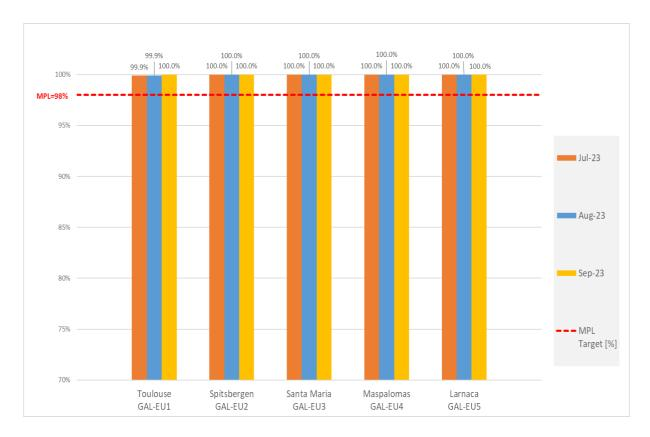


Figure 8: Per Reference Beacon Multi-Burst Location Probability (in %)

#### 3.4.2 LOCATION ACCURACY

The location accuracy performance is defined in the [SAR-SDD] as the probability to produce a location with an error bounded by a given threshold, namely two and five kilometre. The location accuracy MPLs specified in the [SAR-SDD] <sup>8</sup> are valid when the MEOLUT is in "Nominal" mode.

MPL concerns with the five-kilometre error; results are presented per Reference Beacon in single-burst and multi-burst. In particular, Figure 9 shows the monthly single-burst five kilometre location accuracy, which meets the defined MPL of 90% for each of the SAR/Galileo Reference Beacons, with a minimum value of **95.7%**, a best value of **99.8%** and an average over the reported period of **98.7%**.

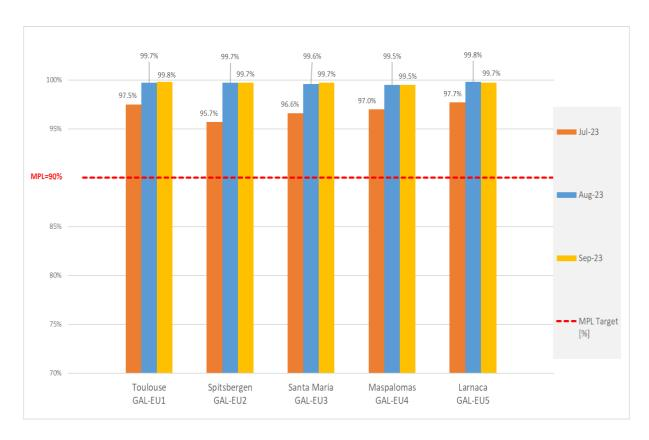


Figure 9: Per Reference Beacon Probability of five-kilometre Accuracy in Single-Burst (in %)

<sup>&</sup>lt;sup>8</sup> Ref.: [SAR-SDD], §5.1.4 (Table 12)

Figure 10 shows the monthly multi-burst five-kilometre location accuracy, which also meets the defined MPL of 95% for each of the SAR/Galileo Reference Beacons, with a minimum value of **98.9%**, a best value of **100%** and an average over the reported period of **99.7%**.

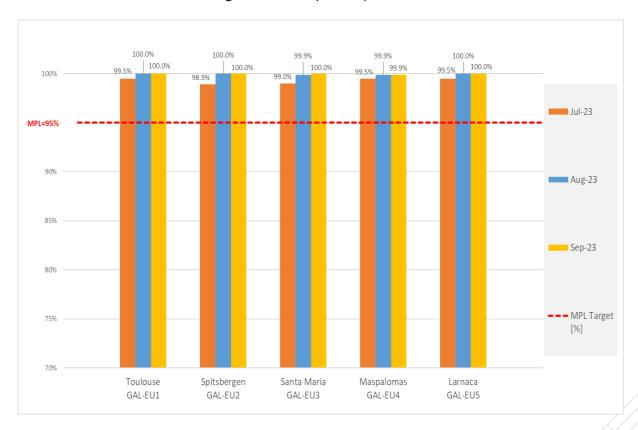


Figure 10: Per Reference Beacon Probability of five-kilometre Accuracy in Multi-Burst (in %)

#### 4 RETURN LINK SERVICE PERFORMANCE

This section reports the following detailed performance figures for the SAR/Galileo Return Link Service, which is a special feature offered by Galileo:

- ♦ Service availability in section 4.1
- ♦ Delivery latency of return link message (RLM) in section 4.2.1
- ♦ Reception probability of RLM in section 4.2.2

#### 4.1 RETURN LINK SERVICE AVAILABILITY

The MPL for the Return Link Service availability is defined in the [SAR-SDD] 9.

The Return Link Service availability MPL is defined over a period of twelve months (long-term), with a sliding window moving one month ahead every month.

During the reported period, the monthly RLS availability was  $\geq$  99.65% every month of the reported period. The normalised value was  $\geq$  99.83% % every month, compliant with the MPL target of 95% defined over twelve months.

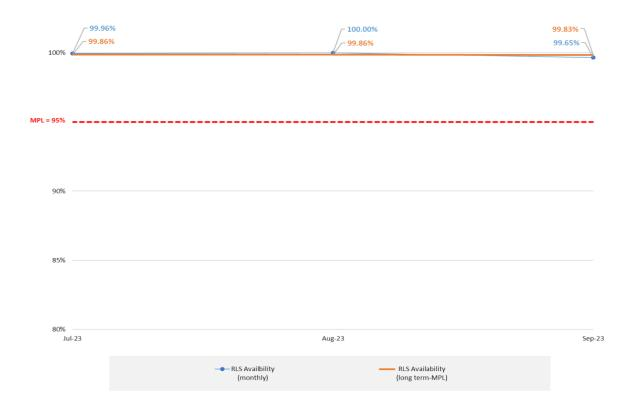


Figure 11: Return Link Service Availability – monthly and long-term Trend

<sup>9</sup> Ref.: [SAR-SDD], §5.2.1 (Table 14)

#### 4.2 RLM DELIVERY LATENCY AND RECEPTION PROBABILITY

The Galileo System delivery latency and RLM Reception Probability MPLs always refer to the percentage of time that the RLS is available and are bounded by transmission of the Galileo Navigation Message in the SIS and the probability of an error free decoding of the RLM fields of the Galileo Navigation Message retrieved from the SIS at the GNSS receiver in, or connected to, the originating alert beacon.

#### 4.2.1 DELIVERY LATENCY

The RLS delivery latency within 15-min performance is computed over a calendar month. The boundaries of the monitored loop are defined in the [SAR-SDD] and the MPL is specified at 99% <sup>10</sup>.

During the reported period, the monthly delivery latency was above the MPL with a minimum value of **99.45**% and an average value of **99.60**%.

Table 5: Return Link Service Monthly Delivery Latency within 15 min

| 2023    |                                       |              |       |       |       |
|---------|---------------------------------------|--------------|-------|-------|-------|
| SAR MPL |                                       | target value | Jul.  | Aug.  | Sep.  |
|         | Delivery Latency within 15 min (in %) | ≥ 99         | 99.45 | 99.69 | 99.67 |

#### 4.2.2 RECEPTION PROBABILITY

The RLS reception probability performance is computed over a calendar month. The MPL defined in the [SAR-SDD] is set to 99% <sup>10</sup>.

During the reported period, the monthly reception probability was above the MPL with a minimal value of **99.68%** and an average value of **99.85%**.

Table 6: Return Link Service Monthly Reception Probability

| SAR MPLs                     |              | 2023  |       |       |
|------------------------------|--------------|-------|-------|-------|
|                              | target value | Jul.  | Aug.  | Sep.  |
| Reception probability (in %) | ≥99          | 99.68 | 99.91 | 99.95 |

-

<sup>&</sup>lt;sup>10</sup> Ref.: [SAR-SDD], §4.4 and §5.2.2 (Table 16)

## 5 SAR/GALILEO SPACE SEGMENT AVAILABILITY

The MPL defined in the [SAR-SDD] is set to 95% <sup>11</sup> for every single SAR transponder (SART), to be normalised annually.

All the satellites met the SAR Transponder availability MPL for the reporting period with values  $\geq$  95.41%, except for GSAT0210.

Virtually, the normalised availability (over twelve consecutive months) for the SAR transponder of GSAT0210 was **72.79%** for July and **64.46%** in August, below the MPL target of 95%. However, the SAR Transponder of GSAT0210 was not active over the whole reporting period.

We remind that GSAT0210 was excluded from the Galileo active constellation since September 5<sup>th</sup>, 2023.

<sup>&</sup>lt;sup>11</sup> Ref.: [SAR-SDD], §5.3 (Table 18)

### 6 SUPPLEMENTARY METRICS

This section reports relevant performance metrics of the SAR/Galileo Service that are not MPLs.

#### 6.1 LOCATION ACCURACY PERFORMANCE WITHIN 2KM

Multi-burst location accuracy within two kilometres has an expected value of 90%<sup>12</sup> defined in the [SAR-SDD]. Such availability figure is met during the reported period for all the reference beacons as displayed in Figure 12.

Figure 12 shows the monthly multi-burst two-kilometre location accuracy which comfortably exceeds the expected value of 90% for each of the SAR/Galileo Reference Beacons, with a minimum value of **91.8%**, a best value of **98.7%** and an average over the reported period of **96.9%**.

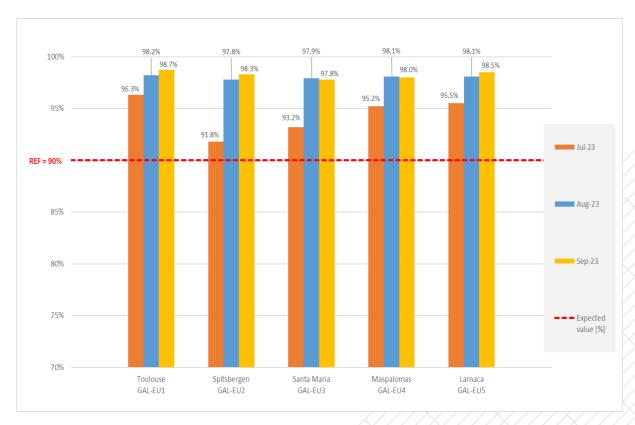


Figure 12: Per Reference Beacon Probability of two-kilometre Accuracy in Multi-Burst (in %)

-

<sup>&</sup>lt;sup>12</sup> Ref.: [SAR-SDD], §5.1.4 (Table 13)

### 6.2 SAR/GALILEO SERVER AVAILABILITY

The [SAR-SDD] does not define a specific target for the SAR/Galileo Orbit Data Server availability, nevertheless it achieved an average value of **99.48%** during the reported period, excluding GSAT0210.

The monthly average availability of orbital data for all Galileo satellites equipped with SAR Transponders and declared available for service is shown in Table 7 for information.

Table 7: SAR/Galileo Orbit Data Server Monthly Availability

|   | 2023    |         | Sep. |
|---|---------|---------|------|
| Other SAR Ground Segment Elements                 | Jul.    | Aug.    |      |
| SAR/Galileo Orbit Data Server Availability (in %) | ≥ 97.43 | ≥ 91.53 | 100  |

### 7 REFERENCES

This section identifies the documents explicitly referenced in this SAR/Galileo Enhanced Service Public Performance Report.

[SAR-SDD] European GNSS (Galileo) SAR/GALILEO Service Definition Document (SAR-SDD), Issue 2.0, European Union, January 2020.

The [SAR-SDD] defines the SAR/Galileo Enhanced Service and its associated Minimum Performance Levels (MPLs).

## 8 LIST OF ACRONYMS

| Acronym                 | Definition   |
|-------------------------|--|
| Cospas-<br>Sarsat<br>EU | Cosmicheskaya Sistyema Poiska Avariynich Sudow-Search and Rescue<br>Satellite-Aided Tracking<br>European Union |
| EUSPA                   | European Union Agency for the Space Programme  |
| FLS                     | Forward Link Service   |
| GSAT                    | Galileo Satellite  |
| GNSS                    | Global Navigation Satellite System   |
| GSC                     | (European) GNSS Service Centre   |
| MEOLUT                  | Medium Earth Orbit Local User Terminal   |
| MPL                     | Minimum Performance Level  |
| MTCF                    | MEOLUT Tracking Coordination Facility  |
| PRN                     | Pseudo-Random Noise  |
| REFBE                   | SAR/Galileo Reference Beacon   |
| RLM                     | Return Link message  |
| RLS                     | Return Link Service  |
| SAR                     | Search And Rescue  |
| SART                    | Search And Rescue Transponder  |
| SDD                     | Service Definition Document  |
| SGC                     | SAR/Galileo Coverage   |
| SIS                     | Signal In Space  |
| SV                      | Space Vehicle  |
|                         |  |

End of Document



European GNSS Service Centre:

https://www.gsc-europa.eu/