



NAVIGATION SOLUTIONS POWERED BY E U R O P E EUROPEAN GNSS (GALILEO) **SAR SERVICE** QUARTERLY PERFORMANCE REPORT JANUARY – MARCH 2020

Copyright © European Union, 2020

This document and the information contained in it is subject to applicable copyright and other intellectual property rights under the laws of the Belgium and other states. This document and information contained in this document may be excerpted, copied, printed, republished, made available to the public by wire or wireless means and/or otherwise provided to third parties only under the condition that the source and copyright owner is clearly stated as follows: "Source: Galileo Enhanced Services - SAR Performance Report January-March 2020 © European Union, 2020". If you do republish we would be grateful if you link back to the GSA website www.gsa.europa.eu. No part of this document, including any part of the information contained therein, in whichever format, whether digital or otherwise, may be altered, edited or changed without prior express and written permission of the European Union, to be requested via the European GNSS Agency, to be requested via https://www.gsa.europa.eu/contact-us, clearly stating the element (document and/or information) and term of use requested. For reproduction or use of photos and any other artistic material, permission may have to be sought directly from the copyright holder.

The designations employed, the representation of the materials and the views expressed by authors, editors, or expert groups, other EU agencies and/or their staff members or other third parties, do not necessarily represent the opinions or the stated policy of either GSA or the European Union. The mention of specific companies or of certain manufacturers' products does not imply that they are endorsed or recommended by the GSA or the European Union in preference to others of a similar nature that are not mentioned. Errors and omissions excepted, the names of proprietary products and copyright holders are distinguished by initial capital letters.

Without prejudice to the terms and conditions of the Galileo SAR Service available here <u>https://www.gsc-europa.eu/sites/default/files/sites/all/files/Galileo-SAR-SDD.pdf</u>, the content of this report provides the characterisation of the Galileo SAR Service performance during the reported period using the various means and tools available at the European GNSS Agency, and is deemed correct. Notwithstanding, the European GNSS Agency and the European Union do not assume any responsibility or liability derived from the accuracy of the data contained therein to the extent permitted by the applicable law.

Should you become aware of any breach of the above terms of use, please notify the European GNSS Agency immediately, through the above-mentioned contact site. Any breach of these terms of use may be subject to legal proceedings, seeking monetary damages and/or an injunction to stop the unlawful use of the document and/or any information contained therein.

The above terms of use shall be governed by the EU law and the national substantive law of Belgium. The courts of Brussels shall have jurisdiction to give judgement for any claims arising out of these terms of use.

By downloading, forwarding, and/or copying this document or any parts thereof, in whichever format, whether digital or otherwise, the user acknowledges and accepts the above terms of use as applicable to him/her.

TABLE OF CONTENTS

1	INTRODUCTION				
2	EXEC	JTIVE SUMMARY	4		
3	SAR/0	GALILEO FORWARD LINK SERVICE PERFORMANCES	7		
	3.1	FORWARD LINK SERVICE AVAILABILITY	7		
	3.2	EUROPEAN MEOLUT FACILITY AVAILABILITY	7		
	3.3	DETECTION PERFORMANCES			
	3.4	LOCATION PERFORMANCES	11		
	3.4.1	LOCATION PROBABILITY	11		
	3.4.2	LOCATION ACCURACY	13		
4	RETU	RN LINK SERVICE PERFORMANCES			
	4.1	RETURN LINK SERVICE AVAILABILITY	15		
	4.2	RLM DELIVERY LATENCY AND RECEPTION PROBABILITY	15		
	4.2.1	DELIVERY LATENCY	15		
	4.2.2	RECEPTION PROBABILITY	16		
5	SAR/0	GALILEO SPACE SEGMENT AVAILABILITY	17		
6	SUPP	LEMENTARY METRICS			
	6.1	LOCATION ACCURACY PERFORMANCE WITHIN 2KM			
	6.2	SAR/GALILEO SERVER AVAILABILITY	19		
7	REFEF	RENCES	20		
8	LIST (DF ACRONYMS			

LIST OF FIGURES

Figure 1: Per MEOLUT Facility Monthly Availability of Nominal Mode [%]	8
Figure 2: Per MEOLUT Facility Monthly Availability of "Nominal + Degraded" Mode [%]	9
Figure 3: Per Reference Beacon Valid Message Detection Probability [%]	10
Figure 4: Per Reference Beacon Single Burst Location Probability [%]	11
Figure 5: Per Reference Beacon Multi-Burst Location Probability [%]	12
Figure 6: Per Reference Beacon Probability of 5km Accuracy in Single Burst [%]	13
Figure 7: Per Reference Beacon Probability of 5km Accuracy in Multi-Burst [%]	14
Figure 8: Per Reference Beacon Probability of 2km Accuracy in Multi-Burst [%]	18

LIST OF TABLES

Table 1: Galileo Reported Constellation Information for the SAR/Galileo Service	2
Table 2: GSC Main Information Web pages About Galileo Status	3
Table 3a: MPL Fulfilment Status Dashboard (Quality)	,4
Table 3b: MPL Fulfilment Status Dashboard (Availability)	5
Table 4: Forward Link Service Monthly Availability, January – March 2020	7
Table 5: Return Link Service Monthly Availability, January – March 2020	.15
Table 6: Return Link Service Monthly Delivery Latency within 15 min, January – March 2020	16
Table 7: Return Link Service Monthly Reception Probability, January – March 2020.	
Table 8: SAR/Galileo Orbit Data Server Monthly Availability, January – March 2020	.19

1 INTRODUCTION

This document is the first edition of the *Galileo Enhanced Service Search and Rescue Service (SAR/GALILEO) Public Performance Report* for the period of January, February and March 2020. Following the declaration of the SAR/Galileo Enhanced Services in January 2020, issue 2.0 of [SAR-SDD] was published, which:

- Defines <u>new MPLs</u>:
 - SAR/Galileo Forward Link Service (FLS) Availability with target 99%;
 - SAR/Galileo Return Link Service (RLS) Availability with target **95**%;
 - Galileo System Return Link Message (RLM) Delivery latency < 15 [min] with target **99**%;
 - Galileo System Return Link Message (RLM) Reception Probability, with target **99**%;
- removes <u>MPLs formerly reported</u>:
 - Location Accuracy within 2 [km], with Multiple Burst, reported now as a metric;
 - o MTCF Element Availability;
 - SARN Availability;
- sets <u>new performance targets</u> for existing MPLs:
 - Location Probability with Single Burst with new target **90**% (previously 75%);
 - Location Accuracy within 5 [km], with Single Burst with new target **90**% (previously 70%).
 - Availability of the SAR Transponders with new target **95**% (previously 90%).

This document reports on the following performance parameters, with respect to their Minimum Performance Levels (MPLs) declared in the [SAR-SDD]:

- ♦ Forward Link Service, Detection and Location Performance;
- ♦ Return Link Service, RLM Delivery Latency and Reception Probability Performance;
- European MEOLUT and Space Segment Availability Performance

The document comprises the following sections:

Section 1: Provides an introduction to this report, including the status of the Galileo constellation for the Search and Rescue Service over the quarterly reporting period.

Section 2: Provides an executive summary of the achieved performance. Details are reported in the following chapters.

Section 3: Provides the detailed performance for the SAR/Galileo Forward Link Service.

Section 4: Provides the detailed performance of the SAR/Galileo Return Link Service.

Section 5: Provides the detailed performance for the SAR/Galileo Space Segment infrastructure availability.

Section 6: Provides supplementary performance metrics of interest, not subject to MPL.

Section 7: The cited reference documents are listed.

Table 1 provides the status of the relevant SAR/Galileo space constellation, for which the performance data has been derived for the reporting period.

Satellite Code	SV ID (PRN)	Cospas-Sarsat ID	Orbital Slot	Status
GSAT-0103	19	419	C04	Available
GSAT-0104	20	420	C05	Available ¹
GSAT-0201	18	418	Ecc ²	Available
GSAT-0202	14	414	Ecc ²	Available
GSAT-0203	26	426	B08	Available
GSAT-0205	24	424	A08	Available
GSAT-0204	22	422	B03	Under Testing ³
GSAT-0206	30	430	A05	Available
GSAT-0207	07	407	C01	Available
GSAT-0208	08	408	C07	Available
GSAT-0209	09	409	C02	Available
GSAT-0210	01	401	A02	Available
GSAT-0211	02	402	A06	Available
GSAT-0212	03	403	C03	Available
GSAT-0213	04	404	C06	Available
GSAT-0214	05	405	C08	Available
GSAT-0215	21	421	A03	Available
GSAT-0216	25	425	A07	Available
GSAT-0217	27	427	A04	Available
GSAT-0218	31	431	A01	Available
GSAT-0219	36	436	B04	Available
GSAT-0220	31	413	B01	Available
GSAT-0221	15	415	B02	Available
GSAT-0222	33	433	B07	Available

Table 1: Galileo Reported Constellation Information for the SAR/Galileo Service

¹ Galileo satellite GSAT-0104 SART is active and used in operations only for SAR/Galileo FLS Service.

² Although Galileo satellites GSAT-0201 and GSA-0202 are located in an eccentric orbit, they have been declared operational for the SAR/Galileo Services

³ Galileo satellite GSAT-0204 SART was Operational from 03/03 for monitoring purposes, until further notice.

For the most up-to-date information, please refer to the European GNSS Service Centre (GSC) Web pages:

GNSS Service Centre Web Resources					
Constellation Information	www.gsc-europa.eu/system-status/Constellation-Information				
Reference Constellation Orbital and Technical Parameters	www.gsc-europa.eu/system-service-status/orbital-and-technical- parameters				
Incident Reporting	<u>www.gsc-europa.eu/helpdesk</u> (Report a Galileo Incident)				
Interactive support to users	www.gsc-europa.eu/helpdesk (Raise your questions)				

Table 2: GSC Main Information Web pages About Galileo Status

Note that the Galileo Help Desk allows close interaction with users, both to support the exploitation of Galileo services and to collect relevant information on signal performance as observed by the users.

Finally, an important service provided by the GSC consists of the provision of detailed orbit data for the Galileo satellites on a server accessible by the SAR community and for which access can be requested via the Galileo Help Desk.

2 EXECUTIVE SUMMARY

During the reported period, the measured SAR/Galileo Service performance figures exceeded the Minimum Performance Level (MPL) targets specified in the [SAR-SDD] with significant margins except for the SAR transponder availability for GSAT0214 and GSAT0103 during February and March respectively.

The following dashboards (Table 3a, Table 3b) summarise the compliance with the MPLs, using the colour coding defined in the subsequent legend.

SAR MPLs		Target Value	Element	Jan-20	Feb-20	Mar-20	
				GAL-EU1 - Toulouse			
				GAL-EU2 - Spitsbergen			
	Detection (Probability)	Valid	>99%	GAL-EU3 - Santa Maria			
				GAL-EU4 - Maspalomas			
				GAL-EU5 - Larnaca			
				GAL-EU1 - Toulouse			
				GAL-EU2 - Spitsbergen			
		5 km [1-12 B]	>95%	GAL-EU3 - Santa Maria			
				GAL-EU4 - Maspalomas			
	Localization (Quality)			GAL-EU5 - Larnaca			
		5 km [SB]		GAL-EU1 - Toulouse			
			>90%	GAL-EU2 - Spitsbergen			
				GAL-EU3 - Santa Maria			
Ce				GAL-EU4 - Maspalomas			
Service				GAL-EU5 - Larnaca			
Š		L.Prob [SB]	>90%	GAL-EU1 - Toulouse			
				GAL-EU2 - Spitsbergen			
				GAL-EU3 - Santa Maria			
				GAL-EU4 - Maspalomas			
				GAL-EU5 - Larnaca			
				GAL-EU1 - Toulouse			
				GAL-EU2 - Spitsbergen			
		L.Prob.[1-12 B]	>98%	GAL-EU3 - Santa Maria			
				GAL-EU4 - Maspalomas			
				GAL-EU5 - Larnaca			
	RLM Delivery	Latency \leq 15 [min]	>99%	Worst case of all REFBEs			
	RLM Reception	Probability	>99%	Worst cas of all REFBEs			

Table 3a: MPL Fulfilment Status Dashboard (Quality)

	SAR MPL	S	Target Value	Element	Jan-20	Feb-20	Mar-20
				GSAT-0103			
				GSAT-0104			
				GSAT-0201			
				GSAT-0202			
				GSAT-0203			
				GSAT-0205			
t∠				GSAT-0206			
pilli				GSAT-0207			
aila		ge		GSAT-0208			
Ava	e	nta		GSAT-0209			
SAR Transponder Availability	ellit	rce		GSAT-0210			
nd	Per Satellite Monthly Percentage	Monthly Pe	>95%	GSAT-2011			
od				GSAT-0212			
ans				GSAT-0213			
Tra				GSAT-0214			
AR				GSAT-0215			
Š				GSAT-0216			
				GSAT-0217			
				GSAT-0218			
				GSAT-0219			
				GSAT-0220			
				GSAT-0221			
				GSAT-0222			
		Nominal		Larnaca			
ņt			>95%	Maspalomas			
me				Spitsbergen			
ity	MEOLUT Status			Larnaca			
d S lide		Nominal or	>97.5%	Maspalomas			
5round Seg Availability	Degraded	- 51.570	Spitsbergen				
SAR Ground Segment Availability	Forward Link Service			>= 99%			
- N	Return Lin	k Service		>=95%			

Table 3b: MPL Fulfilment Status Dashboard (Availability)

Legend

MPL measurement not available or not applicable
Target Value for MPL is fulfilled
Target Value for MPL is NOT fulfilled (less than 10% away from the Target Value)
Target Value for MPL is NOT fulfilled (more than 10% away from the Target Value)

The SAR/Galileo Forward Link and Return Link Service MPLs are computed based on the five SAR/Galileo Reference Beacons (REFBE) located in the SAR/Galileo Coverage area (SGC) defined in the [SAR-SDD] and are provided for the worst and best REFBE location for each of the applicable individual performance parameters.

The **Availability of the SAR/Galileo Forward Link Service** was **99.9**% for the reported period, above the defined MPLs of 99%.

The **Availability of the SAR/Galileo MEOLUT Facilities** in "Nominal" and "Nominal + Degraded" modes during the reporting period remains at excellent levels with annually normalised values better than **99.3**% and **99.5**% respectively, always above the MPL targets of 95% in "Nominal" and 97.5% in "Nominal + Degraded" modes.

The **Performance of the Detection Service** is above expectations, with monthly values of a valid message detection probability after a single transmitted burst over **99.7**%, where the MPL target is 99%.

Excellent values are achieved for the **Performance of Location Probability**, with monthly values higher than **99.3**% for single burst, where the MPL target is 90%, and **99.7%** after 12 transmitted bursts (multi-burst), where the MPL target is 98%.

The **Performance of Location Accuracy** surpasses the targets with monthly values higher than **98.6**% for single burst and **99.1**% for multi-burst transmissions with an accuracy better than 5km, while the MPLs are 90% and 95% respectively.

The **Availability of the SAR/Galileo Return Link Service** was **100**% for the reported period with an MPL set to 95%.⁴

The **RLS Delivery Latency within 15 min** was **99.94**% in average over the reported period for an MPL set to 99%.

The **RLS Reception Probability** was **99.76**% in average over the reported period for an MPL set to 99%.

The **Availability of the SAR Transponders** achieved excellent levels of performance reaching satellite transponder monthly availability of **100%** for almost all space vehicles, except for GSAT-0214 in February, and for GSAT-0103 in March.

⁴ The interface between Cospas-Sarsat and Galileo RLS infrastructure was unavailable for the RLS 11/03/2020 between 12:30 UTC until 13:50 UTC.

3 SAR/GALILEO FORWARD LINK SERVICE PERFORMANCES

This section reports the following detailed performance figures for the SAR/Galileo Forward Link Service:

- ♦ Service availability in section 3.1;
- ♦ European MEOLUT facility availability in section 3.2;
- ♦ Detection Probability in section 3.3;
- ♦ Location Probability in section 3.4.1;
- ♦ Location Accuracy in section 3.4.2.

3.1 FORWARD LINK SERVICE AVAILABILITY

The MPL for the Forward Link Service availability is defined in the [SAR-SDD] ⁵.

The Forward Link Service availability MPL is defined over a period of twelve months (long-term), with a sliding window moving one month ahead every month. As there are not yet 12 months of data available, only the monthly availability is reported for now and until December 2020.

During the reported period, the monthly FLS availability was compliant with the MPL defined over 12 months.

SAR/Galileo FLS Availability	January 2020	February 2020	March 2020
MPL Target [99%]	99.9%	100%	100%

Table 4: Forward Link Service Monthly Availability, January – March 2020

3.2 EUROPEAN MEOLUT FACILITY AVAILABILITY

The MPLs for the availability of the SAR/Galileo European MEOLUT Facility are defined in the [SAR-SDD] ⁶ over a period of twelve months (long-term), with a sliding window moving one month ahead every month. However, Figure 1 and Figure 2 below, also report the EU MEOLUT Local Facility monthly availability (short-term) figures showing the performance trend over time.

During the reporting period, all EU MEOLUT Local Facilities show a long-term normalised "Nominal" mode availability performance compliant with the MPL target specified at 95%, achieving in March

⁵ Ref.: [SAR-SDD], §5.1.1 (Table 9)

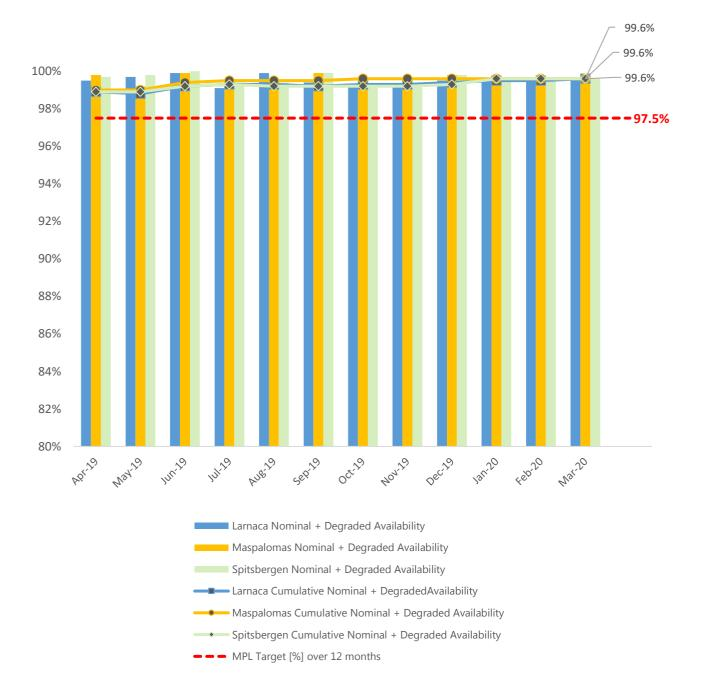
⁶ Ref.: [SAR-SDD], §5.1.2 (Table 10)

2020 values of respectively **99.4**%, **99.4**% and **99.5**% for Larnaca, Maspalomas and Spitsbergen EU MEOLUT Facilities.



Figure 1: Per MEOLUT Facility Monthly Availability of Nominal Mode [%]

The "Nominal + Degraded" availability mode is reported in Figure 2 below with annually normalised values obtained per European MEOLUT Facility during the last twelve months of service, with an MPL target specified at 97.5%. The cumulative values always exceed the MPL for all the three European MEOLUT Facilities during the reporting period with Larnaca, Maspalomas and Spitsbergen reaching all **99.6**% in March 2020.





3.3 DETECTION PERFORMANCES

The detection probability performance is computed for each Reference Beacon as the valid message detection probability after 1 transmitted burst. The detailed computation process for this performance parameter is described in the [SAR-SDD]. The MPLs specified at 99% ⁷ is valid whether the SAR/Galileo MEOLUT Facilities are in Nominal or Degraded Mode. Figure 3 below shows the monthly valid message detection probability for each Reference Beacon, which generally achieved **100%** with the exception of the Larnaca reference beacon in January 2020, with **99.7%**.

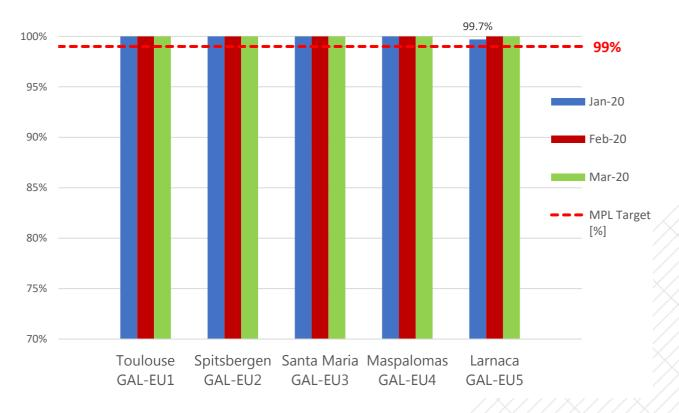


Figure 3: Per Reference Beacon Valid Message Detection Probability [%]

⁷ Ref.: [SAR-SDD], §5.1.3 (Table 11)

Copyright © European Union, 2020

3.4 LOCATION PERFORMANCES

3.4.1 LOCATION PROBABILITY

The location probability performance is computed for each Reference Beacon after 1 transmitted burst (single-burst) and after 12 transmitted bursts (multi-burst). The detailed computation process for this performance parameter is described in the [SAR-SDD] and the MPLs specified at 90% ⁸ in single burst and 98% in multi-burst are valid when the SAR/Galileo MEOLUT Facilities are in Nominal Mode.

Figure 4 below shows the monthly single-burst location probability, which comfortably exceeds the defined MPL of 90% for each of the SAR/Galileo Reference Beacons, with a minimum value of **99.3**%, a best value of **100%** and an average over the reporting period of **99.87**%.

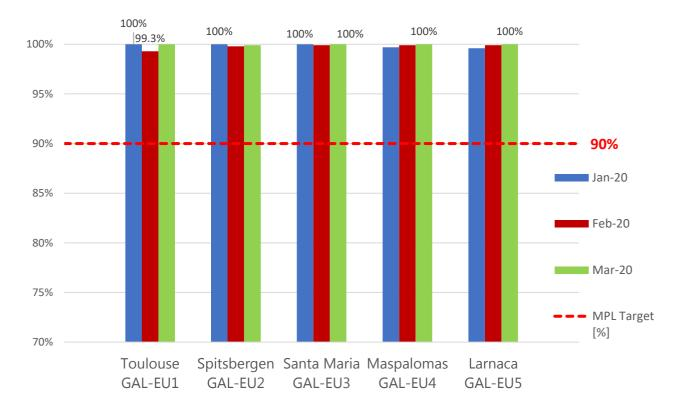


Figure 4: Per Reference Beacon Single Burst Location Probability [%]

⁸ Ref.: [SAR-SDD], §5.1.4 (Table 12)

The multi-burst location probability, displayed in Figure 5 below, is always **100%** for each of the REFBEs, except for the Larnaca REFBE in January when it was **99.7%**. and Toulouse REFBE in February being **99.9%**. However, performance is always exceeding the defined [SAR-SDD]⁶ MPL target of 98%.

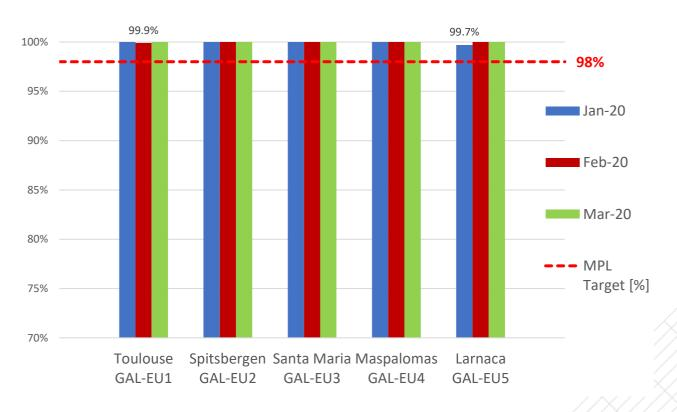


Figure 5: Per Reference Beacon Multi-Burst Location Probability [%]

3.4.2 LOCATION ACCURACY

The location accuracy performance is defined in the [SAR-SDD] as the probability to produce a location with an error bounded by a given threshold, namely 2km and 5km. The location accuracy MPLs specified in the [SAR-SDD] ⁹ are valid when the MEOLUT is in Nominal mode and the results are presented per Reference Beacon in Figure 6, Figure 7 for the 5km error in single-burst and multi-burst and in Figure 8 for the 2km threshold in multi-burst only (reported only as metric).

The single-burst 5km location accuracy depicted in Figure 6 shows compliance by all REFBE to the [SAR-SDD] MPL target of 90%, with average value of **99.3**%, the worst performing REFBE achieving **98.6**% and the best performing **99.9**%.

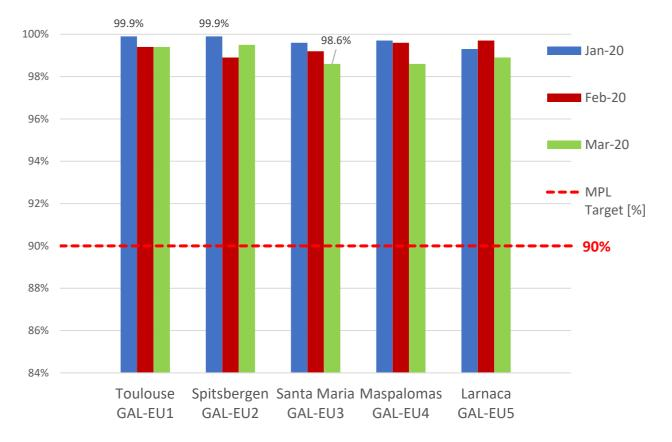


Figure 6: Per Reference Beacon Probability of 5km Accuracy in Single Burst [%]

⁹ Ref.: [SAR-SDD], §5.1.4 (Table 12)

The multi-burst location accuracy with 5km error, presented in Figure 7, achieved excellent levels of performance with average value for all REFBE of **99.8%** comfortably exceeding the [SAR-SDD] MPL specified as 95%. The worst performing REFBE achieved **99.1%** and the best **100%**.

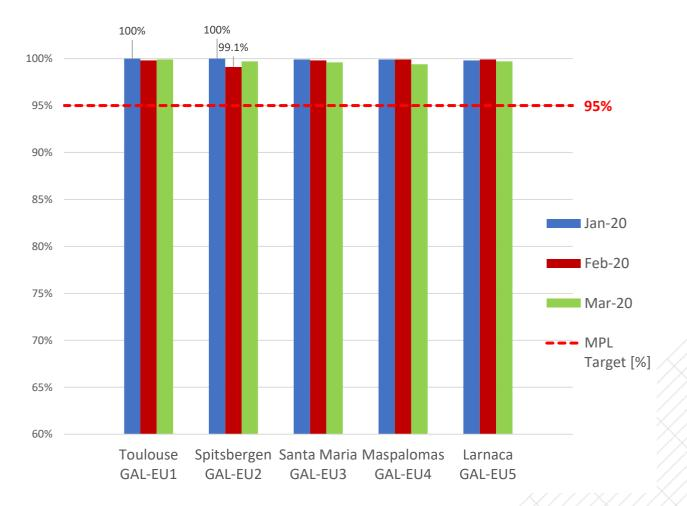


Figure 7: Per Reference Beacon Probability of 5km Accuracy in Multi-Burst [%]

4 RETURN LINK SERVICE PERFORMANCES

4.1 RETURN LINK SERVICE AVAILABILITY

The MPL for the Return Link Service availability is defined in the [SAR-SDD] ¹⁰.

The Return Link Service availability MPL is defined over a period of twelve months (long-term), with a sliding window moving one month ahead every month. As there are not yet 12 months of data available, the value is normalized over the period for which data are available, i.e. January MPL value reports January availably, February MPL value reports the average value for January and February and so on.

During the reported period, the monthly RLS availability was **100**% every month, and then the normalized values were 100% as well which would be compliant with the MPL defined over 12 months.

SAR/Galileo RLS Availability [%]	January 2020	February 2020	March 2020
MPL Target [99%]	100%	100%	100%

Table 5: Return Link Service Monthly Availability, January – March 2020

4.2 RLM DELIVERY LATENCY AND RECEPTION PROBABILITY

The Galileo System delivery latency and RLM Reception Probability MPLs always refer to the percentage of time that the RLS is available and are bounded by transmission of the Galileo Navigation Message in the SIS and the probability of an error free decoding of the RLM fields of the Galileo Navigation Message retrieved from the SIS at the GNSS receiver in, or connected to, the originating alert beacon.

4.2.1 DELIVERY LATENCY

The RLS delivery latency within 15 [min] performance is computed over a calendar month. The boundaries of the monitored loop are defined in the [SAR-SDD] and the MPLs specified at 90% ¹¹.

During the reported period, the monthly delivery latency was above the MPL with an average value of **99.94**%.

¹⁰ Ref.: [SAR-SDD], §5.2.1 (Table 14)

¹¹ Ref.: [SAR-SDD], §4.4 and §5.2.2 (Table 16)

SAR/Galileo RLS Delivery Latency within 15 min [%]	January 2020	February 2020	March 2020
MPL Target [99%]	99.84%	99.97%	99.70%

Table 6: Return Link Service Monthly Delivery Latency within 15 min, January – March 2020

4.2.2 RECEPTION PROBABILITY

The RLS reception probability performance is computed over a calendar month. The MLP defined in the [SAR-SDD] is set to 99% ¹¹.

During the reported period, the monthly reception probability was above the MPL with an average value of **99.76**%.

SAR/Galileo RLS Reception probability [%]	January 2020	February 2020	March 2020
MPL Target [99%]	99.42%	99.86%	100%

Table 7: Return Link Service Monthly Reception Probability, January – March 2020

5 SAR/GALILEO SPACE SEGMENT AVAILABILITY

The MPL defined in the [SAR-SDD] is set to 95% ¹² for every single SAR transponder (SART), to be annually normalised. All Galileo SARTs obtained an excellent availability performance of **100%** every month, exception made for two specific events:

- GSAT-0214 SAR Transponder availability was 88.07% in February 2020, due to an unexpected and autonomous change of on-board payload configuration;
- GSAT-0103 SAR Transponder availability was 52.35% in March 2020, due to an on-board anomaly, followed by maintenance.

¹² Ref.: [SAR-SDD], §5.3 (Table 18)

6 SUPPLEMENTARY METRICS

This section reports availability performance of elements of the SAR/Galileo Ground Segment that are not MPLs.

6.1 LOCATION ACCURACY PERFORMANCE WITHIN 2KM

Multi-burst location accuracy within 2km is no longer an MPL but an Expected value defined in the [SAR-SDD] at 90%¹³.

The expected value is met during the reporting period as displayed in Figure 8. The performance achieved is always better than the target value, with an average of **96.1**%, the best performing REFBE reaching **97.8**% and the worst one attaining **93.2**%.

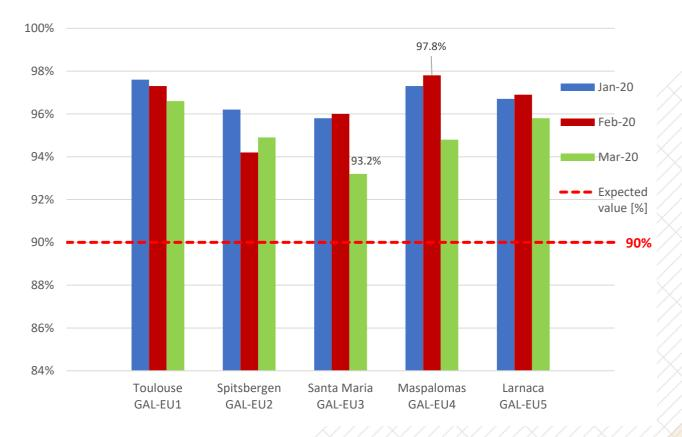


Figure 8: Per Reference Beacon Probability of 2km Accuracy in Multi-Burst [%]

¹³ Ref.: [SAR-SDD], §5.1.4 (Table 13)

6.2 SAR/GALILEO SERVER AVAILABILITY

The [SAR-SDD] does not define specific MPLs for the SAR/Galileo Orbit Data Server availability, nevertheless the service achieved an average availability of 94.98% during the reporting period.

The monthly average availability of orbital data for all Galileo satellites equipped with SAR Transponders and declared available for service is shown in Table 8 below for information.

Other SAR/Galileo Ground Segment Elements	January 2020	February 2020	March 2020
SAR/Galileo Orbit Data Server Availability [%]	88.04%	99.28%	97.62%

Table 8: SAR/Galileo Orbit Data Server Monthly Availability, January – March 2020

7 REFERENCES

This section identifies the documents explicitly referenced in this SAR/Galileo Enhanced Service Public Performance Report.

[SAR-SDD] European GNSS (Galileo) SAR/GALILEO Service Definition Document (SAR-SDD), Issue 2.0, European Union, January 2020.

The [SAR-SDD] defines the SAR/Galileo Enhanced Service and its associated Minimum Performance Levels (MPLs).

8 LIST OF ACRONYMS

Acronym	Definition
Cospas- Sarsat	Cosmicheskaya Sistyema Poiska Avariynich Sudow-Search and Rescue Satellite-Aided Tracking
EU	European Union
FLS	Forward Link Service
GSA	European GNSS Agency
GSAT	Galileo Satellite
GNSS	Global Navigation Satellite System
GSC	European GNSS Service Centre
MEOLUT	Medium Earth Orbit Local User Terminal
MPL	Minimum Performance Level
MTCF	MEOLUT Tracking Coordination Facility
PRN	Pseudo-Random Noise
REFBE	SAR/Galileo Reference Beacon
RLM	Return Link message
RLS	Return Link Service
SAR	Search and Rescue
SARN	Search and Rescue Network
SART	Search and Rescue Transponder
SDD	Service Definition Document
SGC	SAR/Galileo Coverage

Acronym	Definition
SIS	Signal In Space
SV	Space Vehicle

Copyright © European Union, 2020

End of Document



European GNSS Service Centre:

https://www.gsc-europa.eu/