





EUROPEAN GNSS (GALILEO) SERVICES

OPEN SERVICE

QUARTERLY PERFORMANCE REPORT JANUARY - MARCH 2022

Copyright © European Union, 2022

This document and the information contained in it is subject to applicable copyright and other intellectual property rights under the laws of the Belgium and other states. This document and information contained in this document may be excerpted, copied, printed, republished, made available to the public by wire or wireless means and/or otherwise provided to third parties only under the condition that the source and copyright owner is clearly stated as follows: "Source: Galileo Services - Open Service Performance Report January - March 2022 © European Union, 2022".

If you do republish we would be grateful if you link back to the EUSPA website www.euspa.europa.eu. No part of this document, including any part of the information contained therein, in whichever format, whether digital or otherwise, may be altered, edited or changed without prior express and written permission ofthe European Union, to berequested via the EUSPA, https://www.euspa.europa.eu/about/contact, clearly stating the element (document and/or information) and term of use requested. For reproduction or use of photos and any other artistic material, permission may have to be sought directly from the copyright holder.

The designations employed, the representation of the materials and the views expressed by authors, editors, or expert groups, other EU agencies and/or their staff members or other third parties, do not necessarily represent the opinions or the stated policy of either EUSPA or the European Union. The mention of specific companies or of certain manufacturers' products does not imply that they are endorsed or recommended by the EUSPA or the European Union in preference to others of a similar nature that are not mentioned. Errors and omissions excepted, the names of proprietary products and copyright holders are distinguished by initial capital letters. Without prejudice to the terms and conditions of the Galileo Open Service available here https://www.gsc-europa.eu/sites/default/files/sites/all/files/Galileo-OS-SDD_v1.2.pdf, the content of this report provides the characterisation of the Galileo Open Service performance during the reported period using the various means and tools available at the EUSPA, and is deemed correct. Notwithstanding, the EUSPA and the European Union do not assume any responsibility or liability derived from the accuracy of the data contained therein to the extent permitted by the applicable law.

Should you become aware of any breach of the above terms of use, please notify the EUSPA through the above-mentioned contact site. Any breach of these terms of use may be subject to legal proceedings, seeking monetary damages and/or an injunction to stop the unlawful use of the document and/or any information contained therein.

The above terms of use are governed by EU law and the national substantive law of Belgium. The courts of Brussels have jurisdiction to give judgement for any claims arising out of these terms of use.

By downloading, forwarding, and/or copying this document or any parts thereof, in whichever format, whether digital or otherwise, the user acknowledges and accepts the above terms of use as applicable to him/her.

_

This report is based on the OS-SDD v1.2, which was published in mid-December 2021, and is fully applicable during the quarter under consideration.

TABLE OF CONTENTS

1		INTRODUCTION	1
2		EXECUTIVE SUMMARY	5
3		OPEN SERVICE RANGING PERFORMANCE	10
	3.1	PER-SLOT AVAILABILITY OF HEALTHY SIGNAL IN SPACE	10
	3.2	GALILEO SIGNAL IN SPACE RANGING ACCURACY	13
4		UTC AND GGTO DISSEMINATION AND DETERMINATION PERFORMANCE	19
	4.1	AVAILABILITY OF THE GALILEO TIME CORRELATION PARAMETERS AND OF UTC DETERMINATION	19
	4.2	ACCURACY OF GALILEO TIME CORRELATION PARAMETERS	22
5		GALILEO POSITIONING PERFORMANCE	25
	5.1	AVAILABILITY OF THE GALILEO POSITION DILUTION OF PRECISION	25
	5.2	AVAILABILITY OF THE GALILEO POSITIONING SERVICE	27
	5.3	GALILEO MEASURED POSITIONING PERFORMANCE	29
6		TIMELY PUBLICATION OF NOTICE ADVISORY TO GALILEO USERS (NAGUS)	36
7		GALILEO OSNMA PERFORMANCE	39
	7.1	AVAILABILITY OF AUTHENTICATION (MAC) TAGS	39
	7.2	STATISTICS ON SUCCESS OF TAG AUTHENTICATION	41
8		REFERENCES	42
9		LIST OF ACRONYMS	44

LIST OF FIGURES

Figure 1 : "Per-Slot" availability of HEALTHY Signal in Space for the reporting period11
Figure 2 : "Per-Slot" availability of HEALTHY Signal in Space for the reporting period, not normalised11
Figure 3 : Individual, "Per-Satellite" worst-case SIS availability of HEALTHY Signal in Space for the reporting period12
Figure 4 : Monthly percentage of availability of "N" Space Vehicles transmitting a Healthy SIS13
Figure 5 : Worst-case, monthly Galileo SIS Ranging Accuracy (at 95 th and 99.9 th confidence level percentiles) "for any satellite", any SIS (SF and DF combinations)15
Figure 6 : Monthly Galileo SIS Ranging Accuracy (95 th percentile) "for any satellite", measured during reporting period for worst-case, Dual-Frequency (DF)16
Figure 7 : Monthly Galileo SIS Ranging Accuracy (95 th percentile) "for any satellite", measured during the reporting period for worst-case, Single-Frequency (SF)17
Figure 8 : Monthly Galileo SIS Ranging Accuracy (95 th percentile) "over all satellites" (constellation average), measured during the reporting period18
Figure 9 : Monthly availability of the UTC Dissemination Service during the reporting period
Figure 10 : Monthly availability of the UTC Determination \leq 31 [ns] during the reporting
period
period 20
Figure 11 : Monthly Availability of the GGTO Determination, during the reporting period21
Figure 11 : Monthly Availability of the GGTO Determination, during the reporting period21 Figure 12 : Monthly UTC Time Dissemination Accuracy, 95% confidence level22
Figure 11 : Monthly Availability of the GGTO Determination, during the reporting period21 Figure 12 : Monthly UTC Time Dissemination Accuracy, 95% confidence level
Figure 11 : Monthly Availability of the GGTO Determination, during the reporting period21 Figure 12 : Monthly UTC Time Dissemination Accuracy, 95% confidence level
Figure 11 : Monthly Availability of the GGTO Determination, during the reporting period21 Figure 12 : Monthly UTC Time Dissemination Accuracy, 95% confidence level
Figure 11 : Monthly Availability of the GGTO Determination, during the reporting period21 Figure 12 : Monthly UTC Time Dissemination Accuracy, 95% confidence level
Figure 11 : Monthly Availability of the GGTO Determination, during the reporting period21 Figure 12 : Monthly UTC Time Dissemination Accuracy, 95% confidence level
Figure 11 : Monthly Availability of the GGTO Determination, during the reporting period 21 Figure 12 : Monthly UTC Time Dissemination Accuracy, 95% confidence level
Figure 11 : Monthly Availability of the GGTO Determination, during the reporting period 21 Figure 12 : Monthly UTC Time Dissemination Accuracy, 95% confidence level
Figure 11: Monthly Availability of the GGTO Determination, during the reporting period 21 Figure 12: Monthly UTC Time Dissemination Accuracy, 95% confidence level

Figure 24 : Vertical Positioning Error (VPE) for "Galileo-only" users in March 20223	5
Figure 25 : Availability of Tags for Galileo I/NAV orbit & clock data (ADKD0)4	О
Figure 26 : Availability of Tags for the GST-UTC and GGTO Parameters (ADKD4)4	О
Figure 27 : Availability of Tags for Galileo I/NAV orbit & clock data (ADKD12)4	О
Figure 28: Statistics for Dual Frequency – Successful OSNMA Tags4	1
LIST OF TABLES	
Table 1 : Galileo Reported Constellation Information	2
Table 2 : GSC main information web pages for Galileo status	3
Table 3 : MPL Fulfilment Status Dashboard (1/2)	5
Table 4 : MPL Fulfilment Status Dashboard (2/2)	7
Table 5 : GSC web pages for Galileo User Notifications (NAGUs)3	6
Table 6 : NAGUs published during 1 st Quarter of 20223	8

1 INTRODUCTION

This document is the *Galileo Open Service (OS) Public Performance Report* for the period of **January**, **February and March 2022**. Since the declaration of Initial Services (IS) in December 2016, a new edition is published after each quarter, in order to provide the public with information about the Galileo Open Service measured performance statistics.

The document reports on the following performance parameters, with respect to their Minimum Performance Levels (MPLs) declared in the [OS-SDD]:

- ♦ Galileo Open Service Ranging Performance;
- ♦ Galileo UTC and GGTO Dissemination and Determination Performance;
- ♦ Galileo Positioning Performance;
- ♦ Timely Publication of Notice Advisory to Galileo Users (NAGUs)².

In addition, information is provided about magnitudes and metrics which are not subject to MPL target, like it is also the case of the newly introduced reporting on Galileo OSNMA "Public Observation" phase. The document then comprises the following sections:

- Section 1: introduces this report, including the status of the Galileo constellation over the quarterly reporting period.
- Section 2: provides an executive summary describing the achieved performance. Details are reported in the following chapters.
- Section 3: the Open Service Ranging Performance comprises 2 subsections: "Per-slot Availability of HEALTHY Signal in Space" and "Galileo Signal in Space Ranging Accuracy".
- Section 4: the "UTC and GGTO Dissemination and Determination Performance" is presented in two subsections: the "Availability of the Galileo Time Correlation Parameters and of UTC Determination" and the "Accuracy of Galileo Time Correlation Parameters". Performance is evaluated for the Universal Time Coordinated (UTC) Time & Frequency provision Service and the GST-GPS Time Offset (GGTO) Determination.
- Section 5: the "Galileo Positioning Performance" is illustrated in two subsections: "Availability of the Galileo Positioning Service" and "Galileo measured Positioning Performance".
- Section 6: the "Timely Publication of Notice Advisory to Galileo Users (NAGUs)" is analysed.
- Section 7: preliminary performance info about new Galileo OSNMA Service is reported, given the ongoing "Public Observation Phase" announced by the Galileo Service Notice #09 [SvNOTE #09].

² NAGUs are issued publicly by the European GNSS Service Centre (GSC)

Section 8: all the cited reference documents are listed.

Section 9: the adopted terms, acronyms and abbreviations are defined.

Table 1 provides the status of the Galileo constellation for which the performance data has been measured over the reporting period.

Satellite Code	SV ID (PRN)	CCSDS ID [hex]	Orbital Slot	Status
GSAT-0101	11	3A5	B05	Usable
GSAT-0102	GSAT-0102 12		В06	Usable
GSAT-0103	19	3A7	C04	Usable
GSAT-0201	18	261	not-nominal	Not usable
GSAT-0202	14	262	not-nominal	since February 18 th , 2021
GSAT-0203	26	263	B08	Usable
GSAT-0205	24	265	A08	Usable
GSAT-0206	30	266	A05	Usable
GSAT-0207	7	267	C06	Usable
GSAT-0208	8	268	C07	Usable
GSAT-0209	9	269	C02	Usable
GSAT-0210	1	26A	A02	Usable
GSAT-0211	2	26B	A06	Usable
GSAT-0212	3	26C	C08	Usable
GSAT-0213	4	26D	C03	Usable
GSAT-0214	5	26E	C01	Usable
GSAT-0215	21	2C5	A03	Usable
GSAT-0216	25	2C6	A07	Usable
GSAT-0217	27	2C7	A04	Usable
GSAT-0218	31	2C8	A01	Usable
GSAT-0219	36	2C9	B04	Usable
GSAT-0220	13	2C0	B01	Usable
GSAT-0221	15	2C1	B02	Usable
GSAT-0222	33	2C2	B07	Usable
GSAT-0223 ³	34	109	B03	In-orbit test
GSAT-0224 ³	10	10B	B15	In-orbit test

Table 1 : Galileo Reported Constellation Information

³ Launched on 05.12.2021; actually, undergoing In Orbit Test

The two Galileo Space Vehicles GSAT-0201 (E18) and GSAT-0202 (E14) have been temporarily removed from the provision of active service. This was notified with NAGU <u>2021008</u>, and the reason is clarified by Galileo Service Notice #05 (SNGU <u>2021001</u>, [SvNOTE #5]).

For the most up-to-date information about the Galileo Constellation, please refer to the information published by the European GNSS Service Centre (GSC) on its website:

GNSS Service Centre Web Resources										
Constellation Status Information	https://www.gsc-europa.eu/system-service- status/constellation-information									
Reference Constellation Orbital and Technical Parameters	https://www.gsc-europa.eu/system-service- status/orbital-and-technical-parameters									
Incident Reporting (Galileo Incidents Report Form)	http://www.gsc-europa.eu/helpdesk→ "Report a Galileo Incident"									
Interactive support to users (Galileo Help Desk)	http://www.gsc-europa.eu/helpdesk→ "Raise your questions"									

Table 2 : GSC main information web pages for Galileo status

The Galileo Helpdesk at GSC allows close interaction with users, both to support the exploitation of Galileo services and to collect relevant information on signal performance as observed by the users.

The GSC is also responsible for providing the Notice Advisory to Galileo Users (NAGU) messages, as detailed in Section 6.

Note, that since January 2022, the reported metrics are based upon the new [OS-SDD] edition v1.2, which is in force since mid-December 2021.

The main changes with respect to the previous edition are recalled below:

- the MPL on the "Per-Slot" Availability of healthy SIS is increased to 92% (from 87%), for both SF and DF combinations;
- the MPL on availability of PDOP ≤ 6 is increased to 90% (from 77%); moreover, the new target of 87% for the Availability of the same metric at WUL has been introduced;
- the MPL on the Availability of Positioning with a horizontal positioning accuracy better than 7.5 [m] and a vertical positioning accuracy better than 15 [m] (95% confidence level) is increased to 90% (from 77%) for both SF and DF at AUL and to 87% (from 70%) at WUL;

- the MPL on the Availability of the Galileo OS UTC Time Dissemination is <u>increased to **95**%</u> (from 87%);
- the MPL on the Availability of UTC Time Determination accuracy better than 31 ns (95% confidence level) is <u>increased to 95%</u> (from 87%);
- the MPLs on UTC Time and Frequency Dissemination Accuracy are <u>no longer normalised</u> <u>annually</u>; their target values remain unchanged (respectively: 30 [ns] and 3E-13);
- the MPL on GGTO Determination Availability is no longer normalised annually; the target value remains 80%.
- the MPL on GGTO Determination Accuracy target is no longer normalised annually; the target value remains 20 [ns] (95%).
- the targets for MPLs on timely publication of NAGUs are also <u>updated</u>: at least **48 hours** (2 days) before any planned events, and maximum **30 hours** (**1.25 days**) after an unscheduled service event occurs (the values were previously respectively 24 hours and 72 hours).

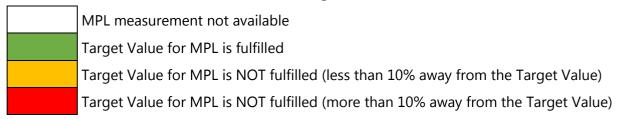
2 EXECUTIVE SUMMARY

During the quarterly reporting period under consideration, the measured Galileo Open Service performance figures exceed the Minimum Performance Level (MPL) targets specified in the [OSSDD], in all cases. The following dashboards summarise the compliance with MPLs, using the colour coding defined in the successive legend:

OS Target MPLs Value		_	Space			Jar	nuary	-22			Fek	oruary	-22			M	arch-	22	
		Vehicle		E5a-E1	E5b-E1	E1	E5a	ESb	E5a-E1	E5b-E1	E1	E5a	ESb	E5a-E1	E5b-E1	E1	E5a	ESb	
			GSAT-0101	E11															
			GSAT-0102	E12															
			GSAT-0103	E19															
			GSAT-0203	E26															
			GSAT-0205	E24															
		curacy, Any Satellite M ≥ 5 M = 7	GSAT-0206	E30															
ρū	Accuracy, Any Satellite		GSAT-0207	E07															
Signal In Space (SIS) Ranging			GSAT-0208	E08															
Rar			GSAT-0209	E09															
SIS)			GSAT-0210	E01															
ce (GSAT-0211	E02															
Spa			GSAT-0212	E03															×
<u>=</u>			GSAT-0213	E04															
gnal	Acc		GSAT-0214	E05															
Sig			GSAT-0215	E21															
			GSAT-0216	E25															
			GSAT-0217	E27															
			GSAT-0218	E31															
			GSAT-0219	E36															
			GSAT-0220	E13															
			GSAT-0221	E15															
			GSAT-0222	E33															

Table 3: MPL Fulfilment Status Dashboard (1/2)

Legend



		OS MPLs		Target Value	Jan-22	Feb-22	Mar-22				
	_	E1/E5a user									
	ver Al	E1/E5b user									
	Accuracy, Over All Satellites	E1 user		≤ 2m [95%]							
	ccura	E5a user									
SIS Ranging	∢	E5b user									
SIS Ra			E1/E5a								
3,	ity		E1/E5b								
	Availability	Per-slot	E1	≥ 92%							
	A	A	Av	Å	Å		E5a				
			E5b								
		PDOP ≤ 6 - F/NAV (E5a)		≥ 90% @ AUL							
		PDOP ≤ 6 – I/NAV	DOP ≤ 6 – I/NAV (E1-B and E5b)								
DOP		PDOP ≤ 6 – F/NA\	/ (E5a)	≥ 87% @ WUL							
Positioning and DOP	Availability	PDOP ≤ 6 − I/NAV (E1-B and E5b)		≥ 87% @ WUL							
ioning	Availa	Dual Frequency E	1-E5a, E1-E5b	≥ 90% @ AUL							
Posit		Single Frequency E1-B, E5a, E5b		≥ 90%@ AUL							
		Dual Frequency E	1-E5a, E1-E5b	≥ 77%@ WUL							
		Single Frequency	E1-B, E5a, E5b	≥ 77%@ WUL							

		OS MPLs	Target Value	Jan-22	Feb-22	Mar-22
	٠,	UTC Time Dissemination	≤ 30ns [95%]			
	Accuracy	UTC Frequency Dissemination	< 3E-13 [95%]			
ing	Ac	GGTO Determination	≤ 20ns [95%]			
Timing	ity	UTC Dissemination	≥ 95%			
	Availability	UTC Determination Accuracy	≥ 95%			
	Ava	GGTO Determination	≥ 80%			
er face	GU	Planned Timeliness	≥ 2 days			
User Interface	NAGU	Unplanned Timeliness	≤ 1.25 days			

Table 4: MPL Fulfilment Status Dashboard (2/2)

The "per-slot" Availability of a Healthy Signal is well above the <u>new MPL threshold</u> of 92%, with averaged monthly values at least equal to 98.64% for every Single-Frequency (E1-B, E5a, E5b) and Dual-Frequency combination (E1/E5a, E1/E5b) during the quarter.

The monthly figures are normalised annually, according to the MPL definition, by a moving average applied over the most recent 12 months.

The Signal in Space Ranging Accuracy shows a 95th percentile monthly accuracy between **0.21** [m] and **0.98** [m] for individual space vehicles ("Any Satellite") on Single Frequency observables ⁴. For Dual Frequency signal combinations ⁵, the figure is in the range from **0.15** [m] to **0.31** [m]. Compliance with the [OS-SDD] MPL, where the threshold is specified as **7** [m], is achieved with considerable margin by all satellites of the Galileo constellation.

Also, the evaluation of worst-satellite ranging error at higher confidence level (99.9%, not subject to MPL) shows good values (ref.: Figure 5): monthly accuracy between **0.84** [m] and **2.02** [m] for individual space vehicles ("Any Satellite") on Single Frequency observables ⁴. For Dual Frequency signal combinations ⁵, the figure is in the range from **0.59** [m] to **1.11** [m].

The average Ranging Accuracy at constellation level (over "All Satellites", ref. Figure 8) provides figures "per signal" that are better than or equal to **0.40** [m] for Single Frequency signals and **0.17** [m] for Dual Frequency signal combinations. The results achieved are almost one order of magnitude better than the specified MPL threshold of 2 [m].

_

⁴ Ranging measurements on the OS signals E1, E5a, E5b.

⁵ Ranging measurements on OS signal combinations E1/E5a, E1/E5b.

Concerning the UTC Time related Service, both Availability of the Dissemination and Availability of Determination with a target Accuracy (\leq 31 [ns]) are characterised, as per Figure 9 and Figure 10. In both cases, metrics had a monthly value of 100% during the entire quarterly reporting period, while the [OS-SDD] new MPL target is 95% for both.

The Availability of GGTO Determination metric was 96.89% in January, 100% in February and March (ref.: Figure 11). We recall that "dummy" GGTO coefficients have been disseminated in January (ref. NAGUs 2022001 and 2022002). The figures provided in §4.1 are no longer obtained by averaging over the last 12 months. The measured values are comfortably above the unchanged [OS-SDD] MPL target of 80%.

Good values are also achieved for the UTC Time Dissemination Service Accuracy (ref.: Figure 12) better than or equal to 5.8 [ns] during the reporting period), the UTC Frequency Dissemination Service Accuracy (offset $\leq 4.9 \times 10^{-14}$, as per Figure 13) and the GGTO Determination Accuracy, better than or equal to 2.8 [ns] in the reporting quarter (ref.: Figure 14). The MPL targets, which are respectively 30 [ns], 3×10^{-13} and 20 [ns], are all met. All figures related to time accuracy maintain the same targets in the new [OS-SDD], but they are now computed on measurement samples collected over 1 month and no longer referred to annual time series.

The [OS-SDD] includes commitments related to a full **3D Positioning Service** that are consistent with the achieved deployment status of the Galileo constellation, which currently includes 22 space vehicles actively contributing to the provision of navigation services. The associated metrics are as follows:

Regarding the **Availability of PDOP** \leq 6 (ref.: Figure 15), the [OS-SDD] in force raises the MPL target for the Average User Location (AUL) to 90%, and introduces a new target, which did not exist before, of 87% for the case of Worst User Location (WUL). In the case of WUL, the measured availability figure was better than or equal to 98.47%, while for AUL it was 99.41% (ref.: Figure 16).

Under the conditions that HPE \leq 7.5 [m] and VPE \leq 15 [m] (95% confidence level), the **Availability** of **Positioning** figures for any Single-Frequency SIS or Dual-Frequency combination at Worst User Location (WUL, ref.: Figure 17) and at Average User Location (AUL, ref.: Figure 18) are as follows:

- in January: 99.96% (DF) and 99.98% (SF) at WUL; 99.99% (DF) and (SF) at AUL;
- in February: 99.70% (DF) and 99.18% (SF) at WUL; 99.93% (DF) and 99.83% (SF) at AUL;
- in March: 99.79% (DF) and 99.98% (SF) at WUL; 99.79% (DF) and 99.98% (SF) at AUL.

The target MPL values <u>have been increased</u> in by the new [OS-SDD], to **87**% at WUL and **90**% at AUL, respectively; these targets are thus met with large margin.

The availability figures are complemented with measured "Galileo-only" 3D positioning performance, attainable when PDOP \leq 6. These metrics are not currently subject to an MPL target, but are reported because of their relevance, being obtained by processing data from a network of reference receivers (ref.: from Figure 19 up to Figure 24).

For Dual-Frequency combinations (E1/E5a and E1/E5b), the 95th percentile confidence level of Horizontal and Vertical 3D Positioning Errors (HPE and VPE, correspondingly) did not exceed 2.04 [m] and 3.48 [m] during the whole quarter. The corresponding RMS values, which are also not subject to an MPL assessment, are within respectively 1.40 [m] and 2.59 [m].

Regarding Publication of NAGUs, 14 NAGUs have been issued in the reporting period, in all cases respecting the requirements for their timeliness. According to the new [OS-SDD], the minimum time for publishing a NAGU before the start of a scheduled event is <u>increased</u> to 48 hours (2 days), and <u>reduced</u> to not more than 30 hours (1.25 days) after the occurrence of an unscheduled one. Additional details about NAGU timeliness are presented in § 6.

3 OPEN SERVICE RANGING PERFORMANCE

In this section of the report, the following performance figures for the Galileo Open Service are provided:

- Per-slot Availability of HEALTHY Signal in Space: annually normalised MPL (ref.: Figure 1), as well as monthly average (ref.: Figure 2) and monthly values for individual space vehicles (ref.: Figure 3) which are provided for info, having no MPL target assigned;
- ♦ Galileo Signal in Space Ranging Accuracy: MPL at 95% confidence level (ref.: Figure 6, Figure 7), and metric at 99.9% confidence level, the latter delivered for info, being not subject to a target (ref.: Figure 5, where it is compared with the MPL at 95%).

3.1 PER-SLOT AVAILABILITY OF HEALTHY SIGNAL IN SPACE

With the new [OS-SDD] in force since December 2021:

• the MPL on the "Per-Slot" Availability of healthy SIS is increased to **92**%, for both SF and DF combinations.

The "Availability of HEALTHY Signal in Space" is defined, for each Galileo operational satellite in a nominal slot, as the percentage of time that the specific satellite broadcasts Galileo Open Service Signals in Space (SIS) that are considered "HEALTHY". The SIS status is derived according to [OSSDD] rules, regarding the configuration of specific L-band SIS status flags and the validity period of Navigation messages.

Figure 1 provides the Signal in Space "per slot" availability of Galileo HEALTHY Signals in Space, averaged over the entire constellation during the reporting period and normalised annually.⁶ The [OS-SDD] Minimum Performance Level (MPL) specifies 92% ⁷ as the target value for this constellation metric. The achieved performance is between 98.64% (Single Frequency SIS E5a and Dual Frequency combination E1-E5a in March) and 99.21% (Single Frequency SIS E1-B, E5B and Dual Frequency combination E1-E5B in January).

The [OS-SDD] foresees an "annual normalisation", which is implemented with a moving average over 12 months. Monthly figures consider only those space vehicles that are declared active members of the constellation during the whole month.

⁷ Ref.: [OS-SDD] §3.4.1 (Table 13)

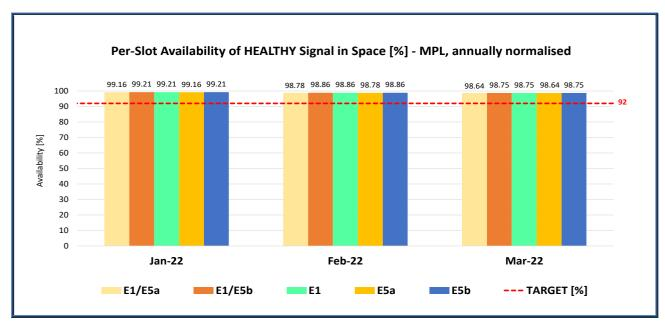


Figure 1: "Per-Slot" availability of HEALTHY Signal in Space for the reporting period

Figure 2 provides the Signal in Space "per slot" availability of Galileo HEALTHY Signals in Space, averaged over the entire constellation during each month, but not normalised; as such, this performance measure is not subject to an MPL target and is provided for info:

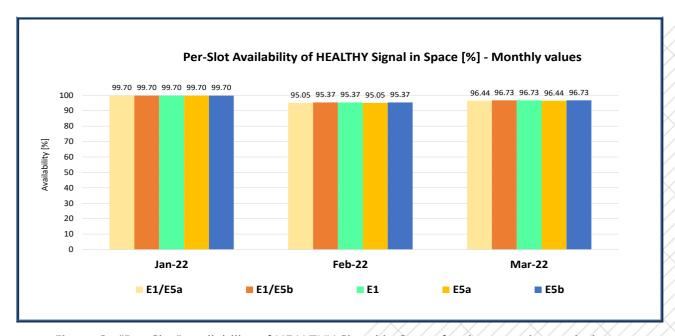


Figure 2: "Per-Slot" availability of HEALTHY Signal in Space for the reporting period, not normalised

The availability of Galileo HEALTHY SIS, evaluated individually per frequency combination, satellite and month (without any averaging/normalisation), is not subject to an MPL target.

During the quarter, referring only to satellites occupying nominal orbit slots, such availability never achieved 100% simultaneously, for all space vehicles. Commenting Figure 3, looking at those monthly values for individual space vehicles:

- in January, no relevant event occurred;
- in February, GSAT-0103 (E19) had healthy SIS availability of 40.9%, due an unplanned event affecting its on-board clock ref.: NAGUs 2022005, 2022007 and 2022008). Furthermore, GSAT-0208 (E08) had healthy SIS availability of 63.99% due to a planned orbit correction manoeuvre (ref.: NAGUs 2022006 and 2022010);
- in March, GSAT-0205 (E24) had healthy SIS availability not higher than 64.48% due to a planned orbit correction manoeuvre (ref.: NAGUs <u>2022010</u>, <u>2022012</u>, <u>2022013</u>); the same happened for GSAT-0209 (E09), with healthy SIS availability of 63.55% (ref.: NAGUs <u>2022011</u> and <u>2022014</u>).

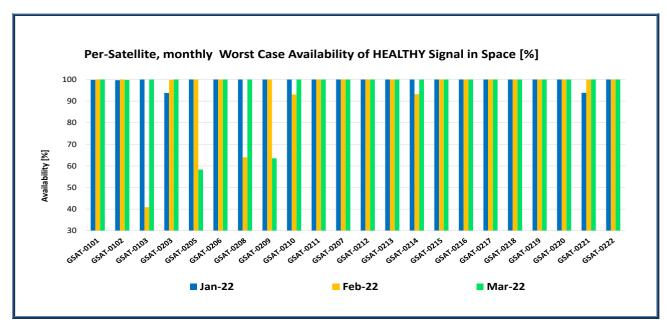


Figure 3 : Individual, "Per-Satellite" worst-case SIS availability of HEALTHY Signal in Space for the reporting period

In addition, Figure 4 provides the monthly percentage of availability of "N" Space Vehicles simultaneously transmitting a Healthy SIS, with Age of Ephemeris \leq 4 [hours].

In the case of N=22, the low percentage value of 19.91% in February is essentially determined by GSAT-0103 (E19) having an unplanned outage lasting 16.5 days, and GSAT-0208 (E08) undergoing an orbit correction manoeuvre that took around 10 days; in March, 21.85% is mainly due to the unavailability of GSAT-0209 (E09) and GSAT-0205 (E24), due to planned orbital correction manoeuvres lasting respectively around 9 days and 11 days.

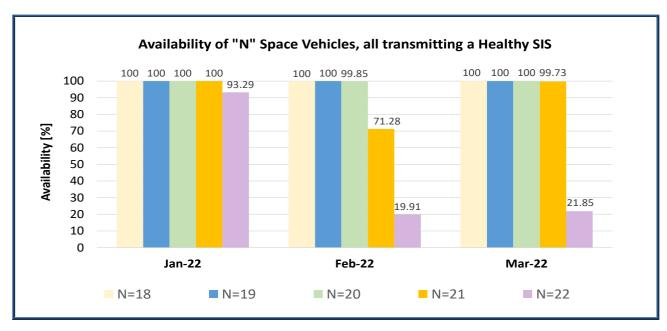


Figure 4: Monthly percentage of availability of "N" Space Vehicles transmitting a Healthy SIS

3.2 GALILEO SIGNAL IN SPACE RANGING ACCURACY

The Galileo Signal In Space Error (SISE) vector provides the instantaneous difference between the Galileo satellite position/clock offset as obtained from the broadcast Navigation message, and the "true" satellite position/clock offset.

The true orbit path and clock performance are precisely reconstructed using sophisticated tools. When projecting SISE to the user location, the obtained scalar value is also named Ranging Accuracy and represents the ranging error affecting a user receiver.

The following figures show the 95th percentile of the monthly global average of the instantaneous Ranging Accuracy, achieved for each Galileo operational satellite and Single Frequency/Dual Frequency combinations. Projection of SISE is implemented at the nodes of a virtual grid, representing all user locations within the Navigation Service coverage area.

Any signals carrying Navigation message information with Age of Time of Ephemeris beyond the validity period of 4 hours are filtered out, as per [OS-SDD] and explained in §5.3.

Figure 6 and Figure 7 show the monthly 95% confidence level metric for Galileo Signal in Space Ranging Accuracy, to be compared against the MPL target levels. Computation is applied "for any space vehicle", over all satellites ⁸ and frequency combinations ⁹, achieving the following results:

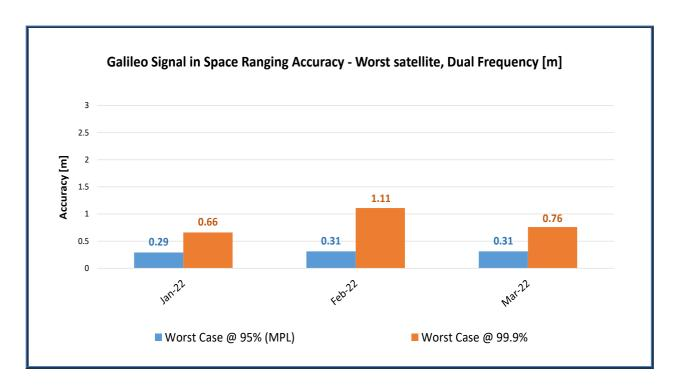
Copyright © European Union, 2022

⁸ Satellites in nominal slots plus Auxiliary Satellites.

Graphics provide worst-case among all SIS (for Single Frequency) or between E1-E5a / E1-E5b for Dual-Frequency combinations

- for individual space vehicles in **January**, worst case values of **0.29** [m] for Dual Frequency and **0.66** [m] for Single Frequency. The best-case values over the month are **0.15** [m] and **0.21** [m], respectively.
- for individual space vehicles in **February**, worst case values of **0.31** [m] for Dual Frequency and **0.98** [m] for Single Frequency. The best-case values over the month are **0.15** [m] and **0.21** [m], respectively.
- for individual space vehicles in **March**, worst case values of **0.31** [m] for Dual Frequency and **0.80** [m] for Single Frequency. The best-case values over the month are **0.16** [m] and **0.25** [m], respectively.

In order to achieve a better view of Galileo ranging performance, Figure 5 below provides the worst-case Ranging Accuracy values at both 95% confidence level (as per [OS-SDD] MPL) and at 99.9% confidence level, the latter value not being subject to any target and given for information only.



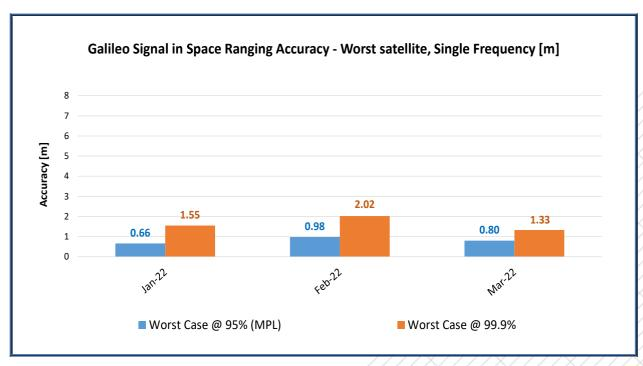
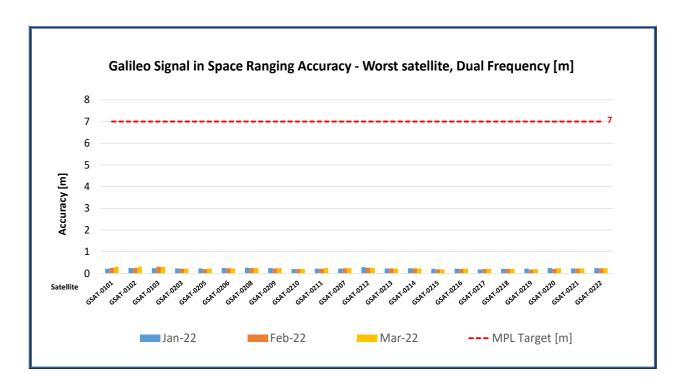


Figure 5: Worst-case, monthly Galileo SIS Ranging Accuracy (at 95th and 99.9th confidence level percentiles) "for any satellite", any SIS (SF and DF combinations)



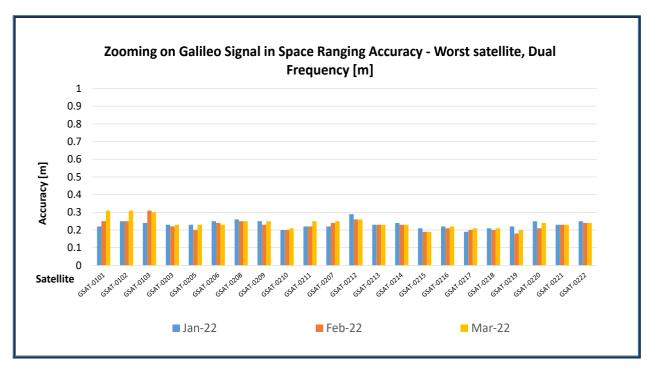
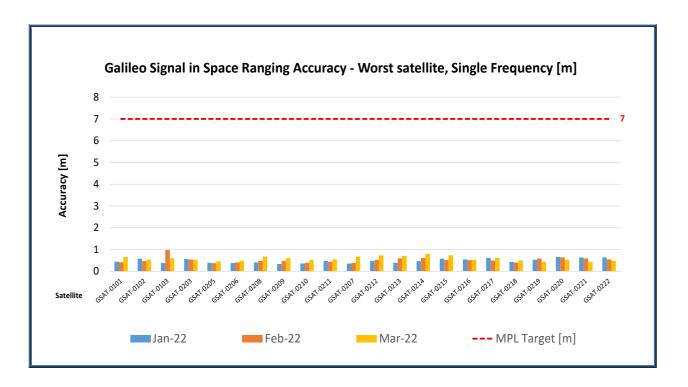


Figure 6 : Monthly Galileo SIS Ranging Accuracy (95th percentile) "for any satellite", measured during reporting period for worst-case, Dual-Frequency (DF)



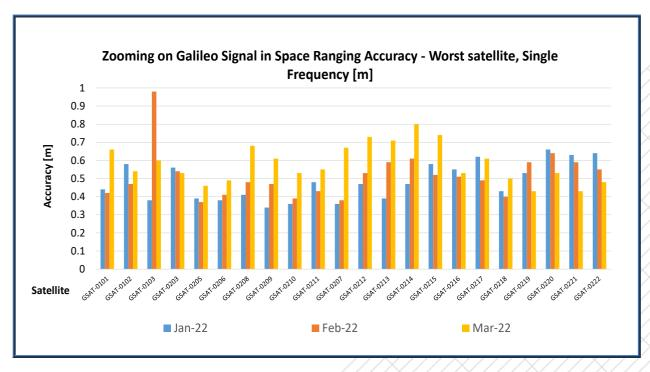


Figure 7 : Monthly Galileo SIS Ranging Accuracy (95th percentile) "for any satellite", measured during the reporting period for worst-case, Single-Frequency (SF)

Compliance with the MPL in [OS-SDD], referring to 95% confidence level, is achieved in all cases, with a specified maximum threshold of 7 [m] ¹⁰ for the monthly performance of each individual satellite.

Figure 8 depicts the average "over all satellites" (constellation mean). Again, the [OS-SDD] MPL target of 2 [m] ¹¹ is met by the Constellation average value.

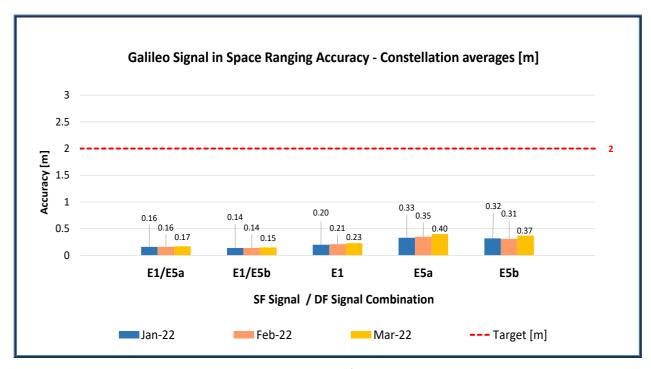


Figure 8 : Monthly Galileo SIS Ranging Accuracy (95th percentile) "over all satellites" (constellation average), measured during the reporting period

¹⁰ Ref.: [OS-SDD] §3.3.1 (Table 9)

¹¹ Ref.: [OS-SDD] §3.3.1 (Table 10)

4 UTC AND GGTO DISSEMINATION AND DETERMINATION PERFORMANCE

In this section of the report the following performance figures are provided:

- ♦ Availability of the Galileo Time Correlation Parameters and of UTC Determination;
- ♦ Accuracy of Galileo Time Correlation Parameters.

4.1 AVAILABILITY OF THE GALILEO TIME CORRELATION PARAMETERS AND OF UTC DETERMINATION

With the new [OS-SDD] in force since December 2021:

- the MPL on the Availability of the Galileo OS UTC Time Dissemination is increased to 95%;
- the MPL on the Availability of UTC Time Determination accuracy better than 31 ns (95%) is increased to **95**%;
- the MPL on GGTO Determination Availability target remains 80%, and is **no longer normalised annually**.

The Availability of the Galileo Universal Time Coordinated (UTC) Time Dissemination Service is defined as the percentage of time that the system provides at least one HEALTHY ranging/timing Signal in Space above a minimum elevation angle of 5 degrees. Figure 9 provides the Worst User Location (WUL) Availability of such service, computed for a virtual grid of user positions over the service coverage area.

As shown, the monthly (short-term) Availability of the Galileo **UTC Dissemination Service** achieved 100% during all three months of the reporting period. The MPL target, <u>increased to</u> 95% ¹² in the new [OS-SDD] is therefore fulfilled with the maximum margin.

Regarding the commitment concerning the **Availability of UTC Time Determination Service** with the assigned accuracy threshold of 31 [ns], results for the observation period are given in Figure 10, with a required percentage of success <u>increased to</u> 95% ¹³. Those targets for Availability are also met with an availability of 100% during the entire quarter.

-

¹² Ref.: [OS-SDD] §3.4.2 (Table 14)

¹³ Ref.: [OS-SDD] §3.4.5 (Table 18)

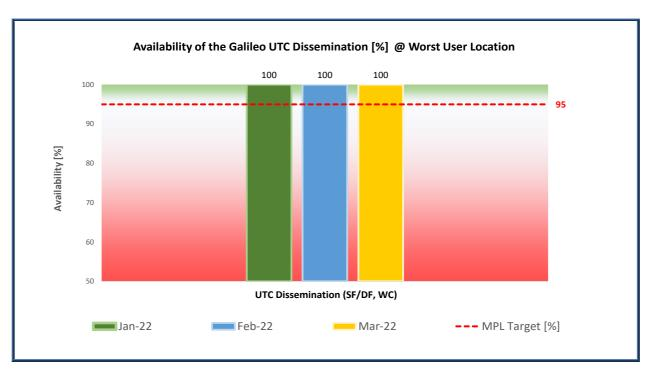


Figure 9: Monthly availability of the UTC Dissemination Service during the reporting period

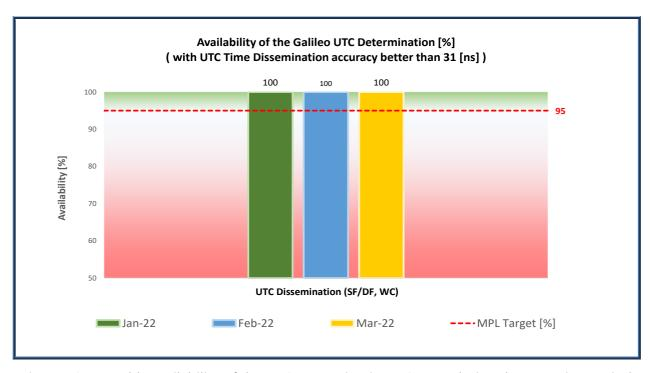


Figure 10 : Monthly availability of the UTC Determination ≤ 31 [ns] during the reporting period

The Availability of Galileo to GPS Time Offset (GGTO) Determination is the percentage of time that the system provides at least one non-dummy GGTO¹⁴ set of coefficients within the Navigation message, acquiring SIS from a space vehicle seen above a minimum elevation angle of 5 degrees.

Figure 11 gives the availability of the GGTO Determination for Worst User Location (WUL), computed for a virtual grid of user positions over the service coverage area. Values are <u>no longer normalised annually</u>, as per new [OS-SDD] MPL definition.

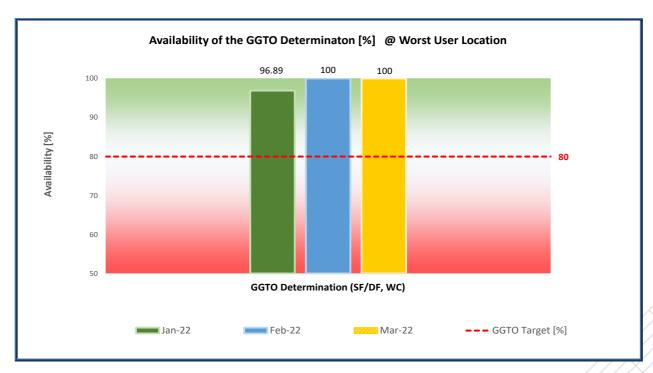


Figure 11: Monthly Availability of the GGTO Determination, during the reporting period

The MPL of 80% ¹⁵ specified by [OS-SDD] for the monthly performance is fully achieved.

Note: the GGTO Determination capability was reduced in January due to the dissemination of "dummy" GGTO coefficients over 1 day (ref.: NAGUs <u>2022001</u>, <u>2022002</u>).

_

[&]quot;Dummy" GGTO is defined in [OS-SDD] and in Galileo SiS ICD in terms of "all 1's" appearing in the GGTO parameters binary slot(s) carried by the Navigation message.

¹⁵ Ref.: [OS-SDD] §3.5.1.2 (Table 20)

4.2 ACCURACY OF GALILEO TIME CORRELATION PARAMETERS

With the new [OS-SDD] in force since December 2021:

- the MPLs on UTC Time and Frequency Dissemination Accuracy are **no longer normalised annually**; their targets remain unchanged (respectively 30 [ns] and 3E-13);
- the MPL on GGTO Determination Accuracy target remains 20 [ns] (95%), but is **no longer normalised annually**.

The Galileo Signal in Space Universal Time Coordinated (UTC) Time Dissemination Accuracy and the Galileo Signal in Space Universal Time Coordinated (UTC) Frequency Dissemination Accuracy are computed as the daily average error of the normalised time and frequency offset relative to UTC for a user equipped with a Standard Timing / Calibration Laboratory Receiver ¹⁶.

Figure 12 shows the 95th percentile of the daily average of the UTC Dissemination Accuracy, <u>not further</u> normalised ¹⁷, whilst observed over each period of 1 months.

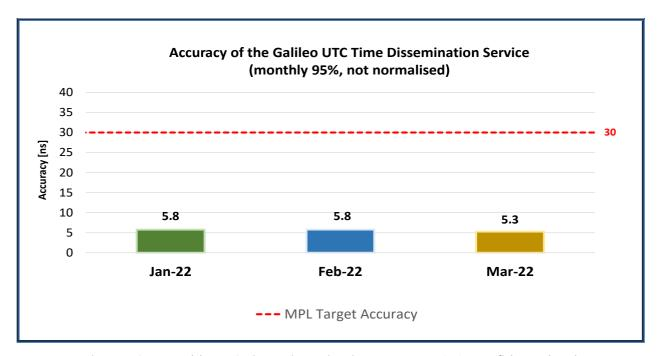


Figure 12: Monthly UTC Time Dissemination Accuracy, 95% confidence level

Note that the final UTC Determination Accuracy experienced by the user will also be affected by ranging errors, on top of the committed UTC Dissemination Accuracy

¹⁷ Ref.: [OS-SDD] §3.3.3 (Table 11)

Figure 13 shows the 95th percentile of the UTC Frequency Dissemination Accuracy, also in this case computed accumulating measurement data over a single month ¹⁸. Figure 14 shows the 95th percentile of the daily average of the GGTO Determination Accuracy, also again not any longer normalised annually ¹⁹.




Figure 13: Long-term 95th percentile of UTC Frequency Dissemination Accuracy

As seen in Figure 12, the UTC (Time) Dissemination Accuracy achieves a very good performance level, with a maximum offset of 5.8 [ns], which is well below the [OS-SDD] Minimum Performance Level specification of 30 [ns] ¹⁷.

Regarding the UTC Frequency Dissemination accuracy, Figure 13 shows that the measured 95th percentile value is less than or equal to **4.9E–14**, which is an order of magnitude better than the [OS-SDD] MPL normalised annual ceiling of **3.0E–13** ¹⁸.

The Galileo to GPS Time Offset (**GGTO**) **Determination Accuracy** is computed as the daily average of the difference between the GST-GPS Time Offset computed using the Galileo navigation message and the true GST-GPS Time Offset.

About the GGTO Determination Accuracy, shown in Figure 14, the measured values are constantly below 3 [ns] in the quarterly reporting period. These figures are within the [OS-SDD] MPL threshold of 20 [ns] ¹⁹, computed with a confidence level of 95%.

¹⁸ Ref.: [OS-SDD] §3.3.3 (Table 12)

¹⁹ Ref.: [OS-SDD] §3.5.1.2 (Table 19)

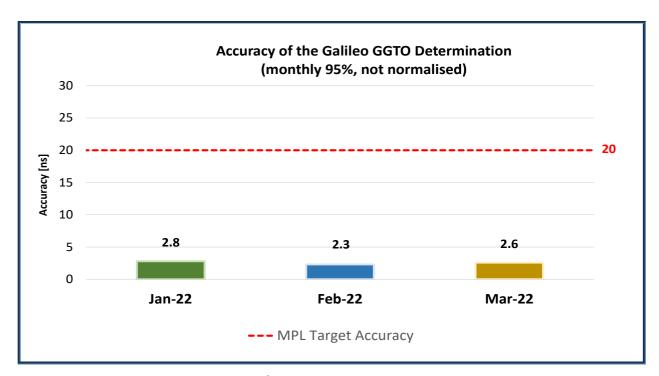


Figure 14: Long-term 95th percentile of GGTO Determination Accuracy

5 GALILEO POSITIONING PERFORMANCE

In this section of the report, the following performance figures are provided:

- ♦ Availability of the Galileo Position Dilution of Precision;
- Availability of the Galileo Positioning Service;
- ♦ Galileo measured Positioning Performance.

These parameters are reported considering only satellites in nominal slots.

5.1 AVAILABILITY OF THE GALILEO POSITION DILUTION OF PRECISION

With the new [OS-SDD] in force since December 2021:

- the MPL on availability of PDOP ≤ 6 is increased to 90%;
- a new MPL is introduced for the availability of the same metric at WUL, with a target of 87%.

The applicable [OS-SDD] defines MPLs on the **Availability of a (3D) PDOP** (Position Dilution of Precision) less than or equal to **6**. As mentioned above, the target for AUL is increased to $90\%^{20}$, while the target for WUL is newly introduced and set to $87\%^{20}$.

Results are presented in Figure 15 and Figure 16, distinguishing between the cases of SIS carrying I/NAV or F/NAV messages.

With figures greater than **98.47**%, the target value is met for the Average User Location (AUL), and exceeded with significant margin for the Worst User Location (WUL).

_

²⁰ Ref.: [OS-SDD] §3.4.3 (Table 15)

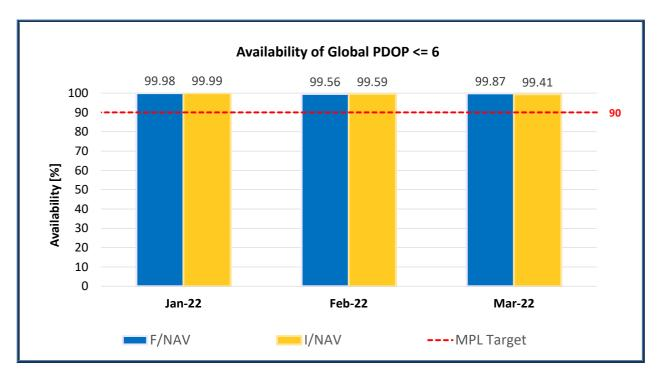


Figure 15 : Monthly Availability of PDOP ≤ 6 at Average User Location (AUL)

Figure 16 shows the Availability of a (3D) PDOP ≤6 at Worst User Location, which is now subject to an MPL target:

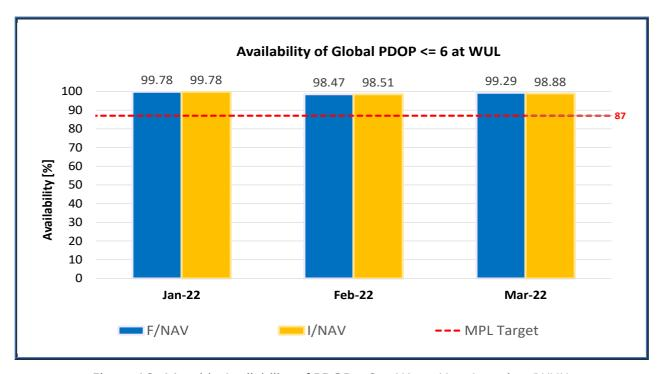


Figure 16 : Monthly Availability of PDOP ≤ 6 at Worst User Location (WUL)

5.2 AVAILABILITY OF THE GALILEO POSITIONING SERVICE

With the new [OS-SDD] in force since December 2021:

• the MPL on the Availability of Positioning with a Horizontal Positioning Accuracy better than 7.5 [m] and a Vertical Positioning Accuracy better than 15 [m] (95% confidence level) is increased to 90% for both SF and DF at AUL and 87% at WUL (was 70%).

The [OS-SDD] defines the **Availability of Positioning**, under the condition that location error due to system contribution is required to be not worse than **7.5** [m] for the horizontal component (HPE), and not worse than **15** [m] for the vertical one (VPE), evaluated at 95%.

Different targets are assigned: <u>increased to</u> 87% ²¹ at Worst User Location (WUL), and to 90% ²² for the Average User Location (AUL).

The achieved results are shown separately for the case of worst Single Frequency SIS (E1, E5a, E5b) and of worst Dual Frequency combination (E1-E5a, E1-E5b) in the following Figure 17 and Figure 18. The target values are met with large margins.

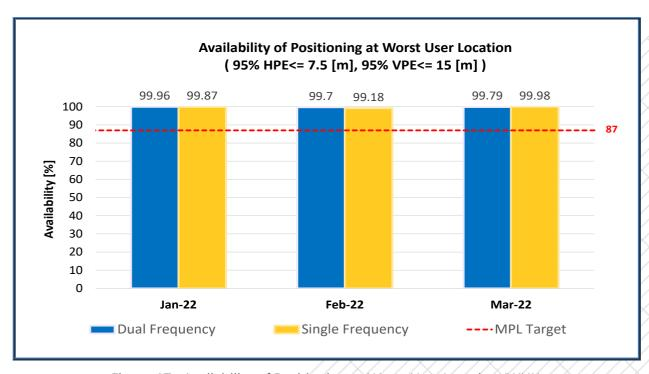


Figure 17: Availability of Positioning at Worst User Location (WUL)

²¹ Ref.: [OS-SDD] §3.4.4 (Table 17)

²² Ref.: [OS-SDD] §3.4.4 (Table 16)

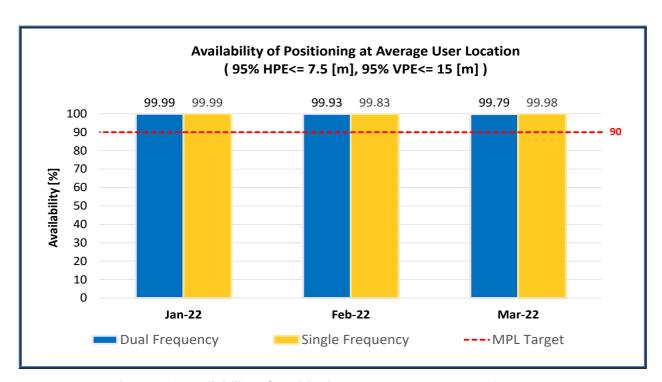


Figure 18: Availability of Positioning at Average User Location (AUL)

5.3 GALILEO MEASURED POSITIONING PERFORMANCE

Although the Galileo FOC constellation is not yet completely deployed, since August 2019 the 3D Positioning Service achievable with the Galileo system is subject to a commitment regarding the Availability for given Positioning Accuracy targets, as reported in the previous section 5.2.

In addition, this section provides Navigation Sensor Error estimates for a full (3D) solution of Navigation equations, i.e.: the Horizontal and Vertical Positioning Accuracy performance based on real measurements, collected over a number of test receivers, solving for user coordinates with a constraint of PDOP \leq 6 and following [OS-SDD] recommendations regarding SIS health status and "Age of Ephemeris" 23 .

As specified in the [OS-SDD], Navigation message coefficients with an "Age of Ephemeris" beyond 4 hours are no longer considered valid, so that ranging observables from the corresponding satellite and signal should not be used for positioning and/or time measurement purposes.

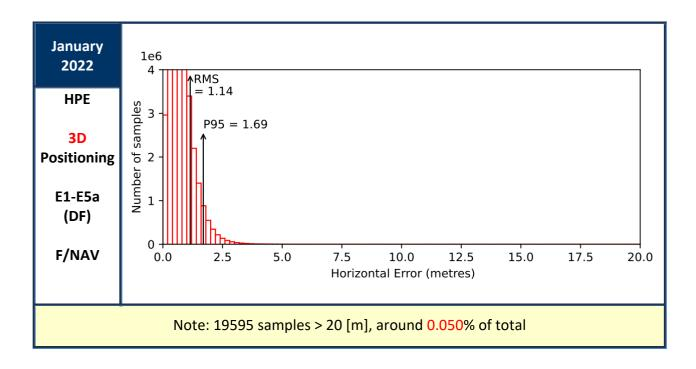
Samples affected by local issues, thus not attributable to Galileo SIS, are no longer included in the reported results, based on the adoption of an automatic outlier detection filtering, which was introduced in January 2020.

In the following figures, the horizontal axis is limited on each plot to a maximum error of 20 metres. Each figure also reports the number of samples exceeding a horizontal or vertical error larger than 20 [m].

Positioning performance is reported considering only satellites in the nominal slots.

-

The Time of Ephemeris (toE in the [OS-SDD]), also called Ephemeris Reference Time (toE in the [SIS-ICD], section 5.1.1.), is disseminated in the Navigation message, as part of the Precision Ephemeris Set. The terms "Age of Ephemeris" mentioned by the [OS-SDD] and "Time from ephemeris reference epoch" appearing in the [SIS-ICD] are equivalent.



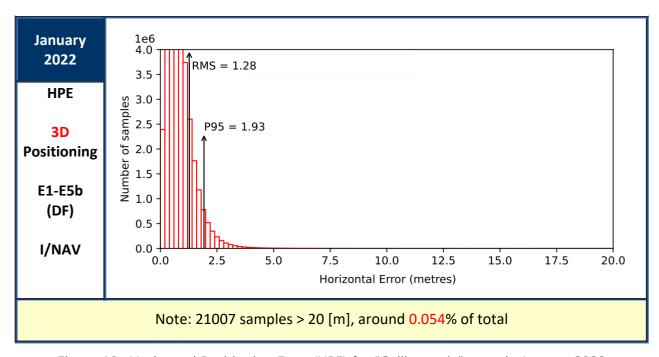
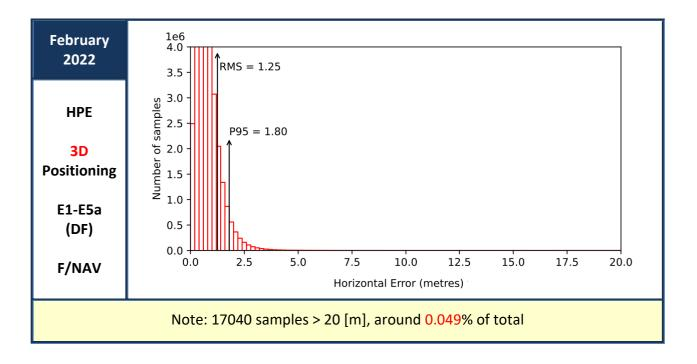


Figure 19: Horizontal Positioning Error (HPE) for "Galileo-only" users in January 2022



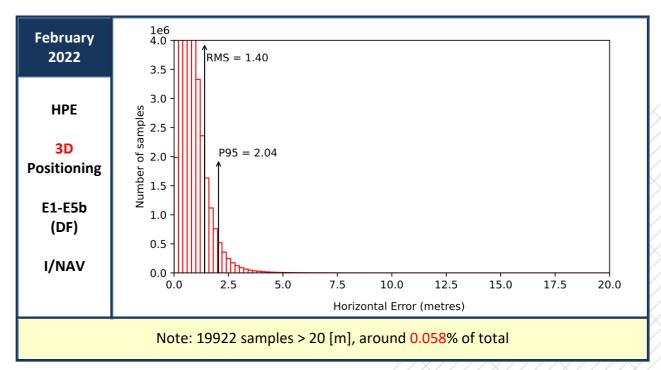
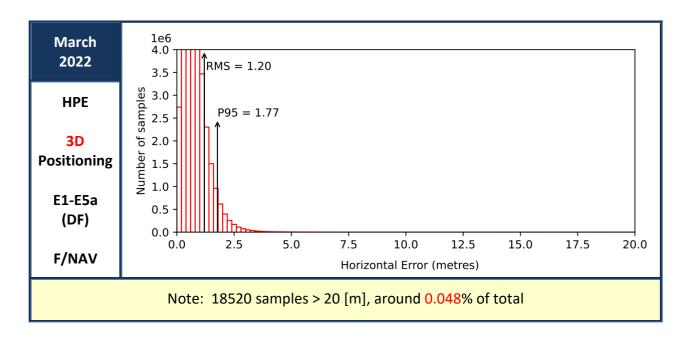


Figure 20: Horizontal Positioning Error (HPE) for "Galileo-only" users in February 2022



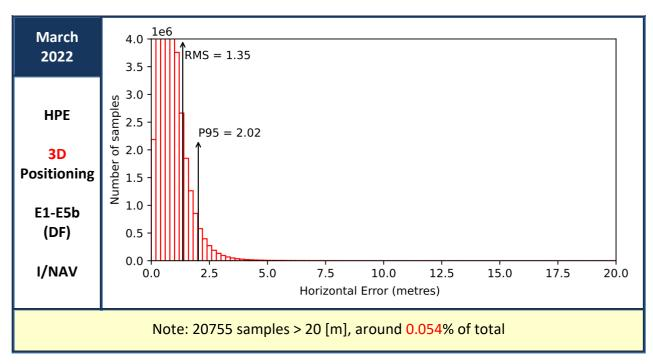
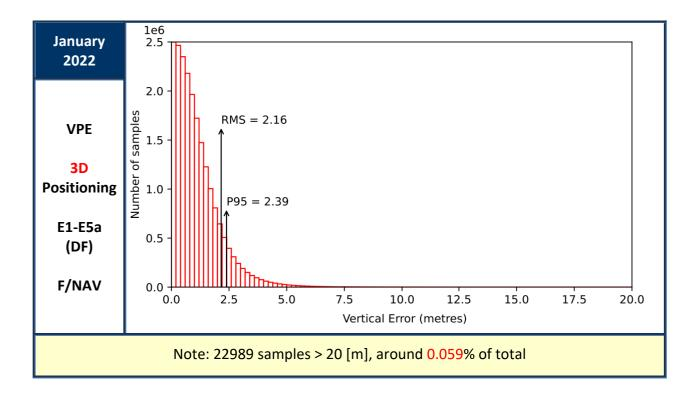


Figure 21: Horizontal Positioning Error (HPE) for "Galileo-only" users in March 2022



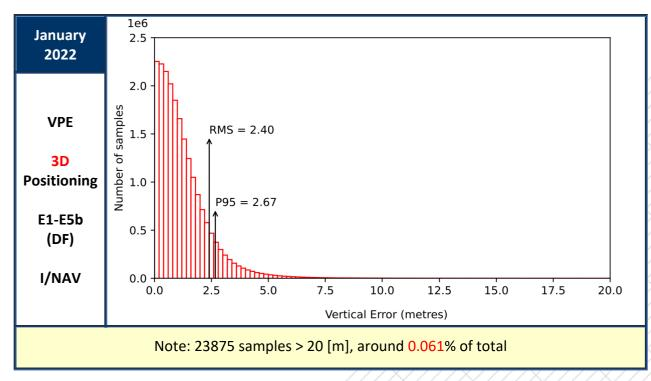
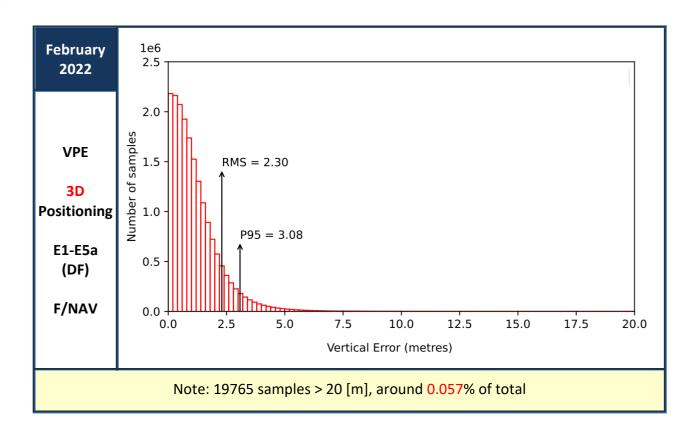


Figure 22: Vertical Positioning Error (VPE) for "Galileo-only" users in January 2022



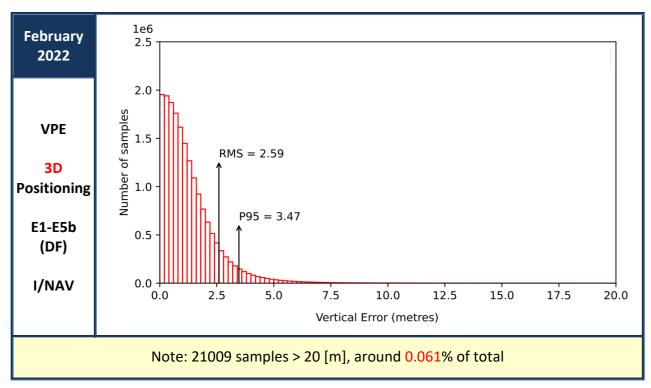
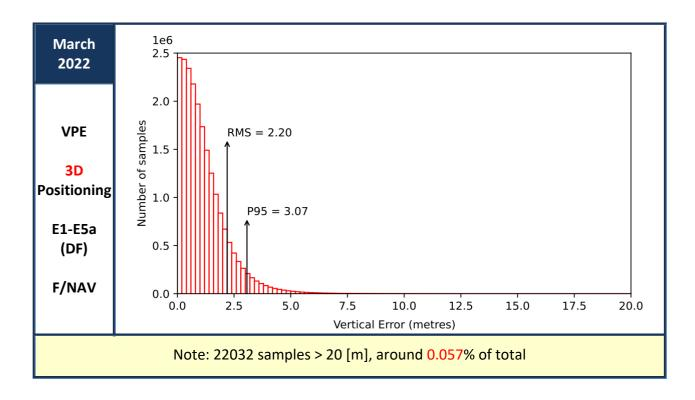


Figure 23: Vertical Positioning Error (VPE) for "Galileo-only" users in February 2022



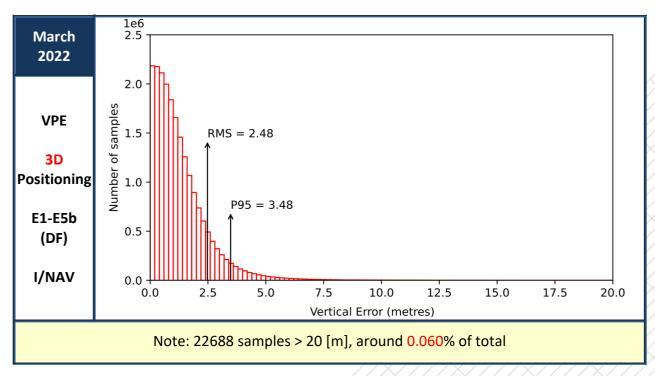


Figure 24: Vertical Positioning Error (VPE) for "Galileo-only" users in March 2022

6 TIMELY PUBLICATION OF NOTICE ADVISORY TO GALILEO USERS (NAGUS)

The European GNSS Service Centre (GSC) is responsible for timely publication of Notice Advisory to Galileo Users (NAGU) messages on its web pages:



Table 5 : GSC web pages for Galileo User Notifications (NAGUs)

With the new [OS-SDD] in force since December 2021:

- NAGUs related to Planned events need to be published at least 48 hours ²⁴ (previously 24 hours) before the start of the event
- For Unplanned events, the [OS-SDD] specifies a delay of up to 30 hours ²⁴ (previously 3 days) from the detection of the unplanned event until a corresponding NAGU is issued.

The summary of NAGUs that have been published during the reporting period is as per the following Table 6. NAGU publication timeliness requirements were met with large margins, as per figures reported in the table.

During the quarter, **14** NAGUs have been published, belonging to the "Unplanned" category. In particular:

- in **January**, **4** NAGUs were issued: 1 of category "planned", 3 "unplanned"; among the unplanned, only one refers to an outage: the distribution of "dummy" GGTO coefficients;
- in **February**, **6** NAGUs were issued; 2 of category "planned", 4 "unplanned"; two of the unplanned ones relate to a failure: the issue temporarily affecting the on-board clock of GSAT-0103 (E19)
- in March, 4 NAGU has been published, 1 of category "planned", 3 "unplanned"; none of the unplanned ones was announcing an outage.

_

²⁴ Ref.: [OS-SDD] §3.6.1 (Table 21)

Table 6 provides a summary of published NAGUs during the quarter.

Month	NAGU Type	Reason for publishing	Notice Advisory ID	NAGU Categ.	Timeliness
January	GENERAL (TIMING UNP_UNUFN)	Advising users about lack of transmission of valid GGTO coefficients, since 03/01/2022 @ 13:10 UTC (until further notice).	<u>2022001</u>	U	Timely published 0.191 days after the outage event
	GENERAL (TIMING USABLE)	Announcing the recovered broadcast of valid GGTO parameters, since 03/01/2022 @ 12:21 UTC	2022002	U	Timely published 0.173 days after the recovery event
	PLN_OUTAGE	Warning about the unavailability of GSAT-0102 (E12), all Navigation signals, since 18/01/2022 @ 14:00 UTC	2022003	Р	Timely published 3.95 days before the planned event
	USABLE	Announcing the recovered availability of GSAT-0102 (E12), all Navigation signals, since 18/01/2022 @ 16:41 UTC	<u>2022004</u>	U	Timely published 0.173 days after the service restart
February	UNP_UNUFN	Warning about the unavailability of GSAT-0103 (E19), all Navigation signals, since 03/02/2022 @ 23:44 UTC	<u>2022005</u>	U	Timely published 0.542 days after the outage event
	PLN_MANV	Warning about the unavailability of GSAT-0208 (E08), all Navigation signals, since 15/02/2022 @ 11:05 UTC	<u>2022006</u>	Р	Timely published 3.87 days before the planned event
	EXTNS	Extending outage duration envisaged for satellite GSAT-0103 (E19).	2022007	U	Timely published 0.240 days after the corresponding decision undertaken by the Service Delivery Manager

Month	NAGU Type	Reason for publishing	Notice Advisory ID	NAGU Categ.	Timeliness
February	USABLE	Announcing the recovered availability of GSAT-0103 (E19), all Navigation signals, since 20/02/2022 @ 12:51 UTC	2022008	U	Timely published 0.912 days after the recovery event
	PLN_MANV	Warning about the unavailability of GSAT-0205 (E24), all Navigation signals, since 01/03/2022 @ 11:10 UTC	2022009	Р	Timely published 3.88 days before the planned event
	USABLE	Announcing the recovered availability of GSAT-0208 (E08), all Navigation signals, since 25/02/2022 @ 13:21 UTC	2022010	U	Timely published 0.194 days after the service restart
March	PLN_MANV	Warning about the unavailability of GSAT-0209 (E09), all Navigation signals, since 14/03/2022 @ 03:00 UTC	<u>2022011</u>	Р	Timely published 3.63 days before the planned event
	EXTNS	Extending outage duration envisaged for satellite GSAT-0205 (E24).	2022012	U	Timely published 0.249 days after the corresponding decision undertaken by the Service Delivery Manager
	USABLE	Announcing the recovered availability of GSAT-0205 (E24), all Navigation signals, since 12/03/2022 @ 11:36 UTC	2022013	U	Timely published 0.152 days after the service restart
	USABLE	Announcing the recovered availability of GSAT-0209 (E09), all Navigation signals, since 25/03/2022 @ 10:22 UTC	<u>2022014</u>	U	Timely published 0.203 days after the service restart

NAGU Categorisation for timeliness evaluation: "P" = Planned, "U" = Unplanned

Table 6 : NAGUs published during 1^{st} Quarter of 2022

7 GALILEO OSNMA PERFORMANCE

In November 2021, as per [SvNOTE #09], EUSPA officially initiated the OSNMA "Public Observation Test Phase", which involves the dissemination of a Test SIS and the active involvement of key stakeholders and interested parties. This allows receiver manufacturers, application developers and members of research institutions to access for the first time a real OSNMA data stream from the Galileo space segment.

EUSPA started a regular measurement of OSNMA key performance metrics applicable at this stage. Even if the parameters characterising the quality of delivered OSNMA Service are not currently subject to any MPL target, they are of interest and are reported starting with this Quarterly Report.

The main performance parameters currently detailed in the following are:

- OSNMA Availability, measured as the percentage of time that the user is receiving OSNMA
 Tags to perform a new authentication event, and this for the different navigation data types
 that are authenticated. Availability is measured for a Tag length of 80 bits. Please refer to the
 applicable Interface Control Document [OSNMA SIS-ICD] and the Guidelines for the OSNMA
 implementation at user receiver [OSNMA Rx GL];
- percentage of OSNMA Tag verification success. This characterisation is provided to allow developers to cross-check their observed authentication performance. Any root cause leading to MAC verification failures will be corrected for the service provision phase.

7.1 AVAILABILITY OF AUTHENTICATION (MAC) TAGS

The following Navigation message Authentication types are considered:

- Type ADKD0 → for the Galileo I/NAV Orbit and Clock correction data of Word Types 1 5.
 Availability figure is measured as the percentage of time that at least 2×40-bit ADKD0 MACs can be accumulated for all space vehicles, within a period of 120 [s].
- Type ADKD4 → for the Galileo GST-UTC and GST-GPS conversion parameters.
 Availability figure is measured as the percentage of time that at least 2×ADKD4 MACs can be accumulated from at least one satellite, within a period of 60 [s].
- Type ADKD<u>12</u> → for the Galileo I/NAV data of Word Types 1 5, targeting receivers with low synchronization requirements.
 - Availability figure is measured as the percentage of time that at least 2×40-bit ADKD12 MACs can be accumulated from at least 4 satellites, within a period of 240 [s].

Results obtained during the Quarter are shown in the following:

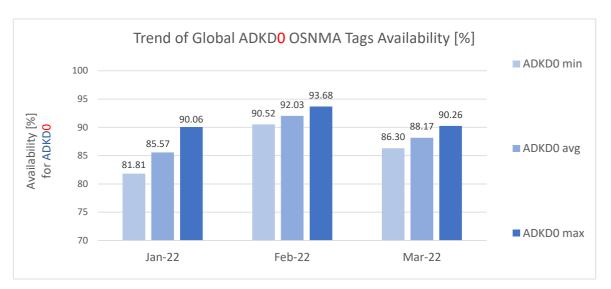


Figure 25: Availability of Tags for Galileo I/NAV orbit & clock data (ADKD0)

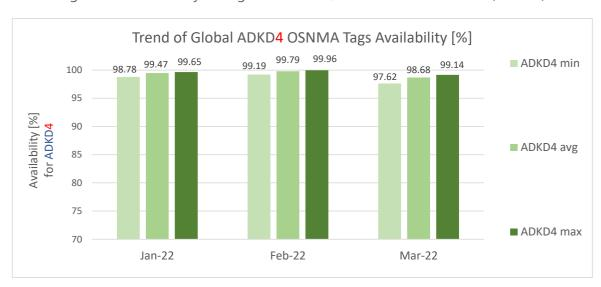


Figure 26: Availability of Tags for the GST-UTC and GGTO Parameters (ADKD4)

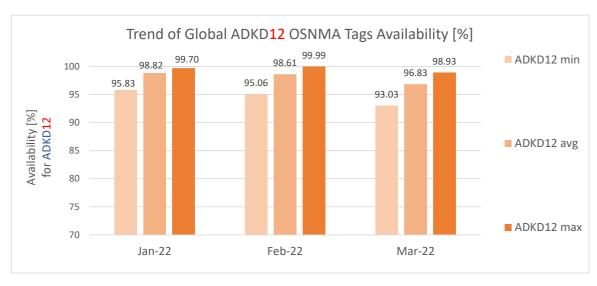


Figure 27: Availability of Tags for Galileo I/NAV orbit & clock data (ADKD12)

In January, on 13.01.2022 a Planned Outage was scheduled, with unavailability of the OSNMA service for 2 about hours. This was communicated in advance to the users registered as part of the OSNMA Test Phase.

7.2 STATISTICS ON SUCCESS OF TAG AUTHENTICATION

The following table shows the percentage of OSNMA Tag verification success depending on user receiver operation (Single-Frequency, Dual-Frequency) and on the kind of authentication performed (ADKD Type):

			Jan-22	Feb-22	Mar-22
≥	Single Frequency	ADKD0	99.93	99.93	99.96
		ADKD4	99.96	99.98	99.96
	S Fre	ADKD12	99.96	99.97	99.97
OSI %]					
] Successful	ıcy	ADKD0	99.93	99.93	99.96
	Dual Frequency	ADKD4	99.96	99.98	99.96
	Fre	ADKD12	99.96	99.97	99.97

Figure 28: Statistics for Dual Frequency – Successful OSNMA Tags

Percentages in Figure 28 are generally better than during the previous quarter, notwithstanding the fact that:

- they include performance related to the Auxiliary space vehicles GSAT-0201 (E18) and GSAT-0202 (E14), even though those satellites were not declared usable and contributed with lower figures that the other ones;
- an unplanned OSNMA outage occurred on 18/03/2022, lasting around 5 hours, which was communicated to the registered OSNMA test users.

During the reporting quarter, no verification failures took place for the DSM, TESLA keys and MACSEQ elements.

8 REFERENCES

This section identifies the documents explicitly referenced in this Galileo Open Service Public Performance Report.

[SIS-ICD	l Euro	pean GNSS (Galileo	Open Servi	ice Signal-In-S	pace Interface Control

Document (OS-SIS-ICD), Issue 2.0, European Union, January 2021

[IONO] Ionospheric Correction Algorithm for Galileo Single Frequency Users, Issue

1.2, European Union, September 2016

[OS-SDD] European GNSS (Galileo) Open Service Definition Document (OS-SDD),

Issue 1.2, European Union, May 2019.

[SvNOTE #4] Service Notice #04 - Use of the Galileo satellites GSAT-0201 and GSAT-

0202

[SvNOTE #5] <u>Service Notice #05</u> - Unavailability of the Galileo Auxiliary satellites

GSAT-0201 and GSAT-0202

[SvNOTE #09] <u>Galileo Service Notice #09</u> - Officially announcing the beginning of Galileo

OSNMA "Public Observation Phase", which implies the dissemination of a Test SIS and the active involvement of key stakeholders and parties interested in this new Service, devoted to the authentication of the

engineering information carried by the Navigation signal.

[OSNMA SIS-ICD] On November 18th 2020 @ 15:28 UTC, Galileo satellites started the

transmission of authentication information, for testing purposes: first-ever signal-in-space (SIS) dissemination with OSNMA data, according to the

OSNMA SIS-ICD applicable during this phase.

[OSNMA Rx GL] Receiver Guidelines have been published to support the implementation

of Galileo OSNMA at user receiver level.

Previous documents are available to users through the web portal of the European GNSS Service Centre (http://www.gsc-europa.eu/), with the exception of Issue 1.0 of the OS-SDD.

IMPORTANT NOTE

Since mid-December 2021, the [OS-SDD] version in force is Issue 1.2, which is the version that is immediately accessible for download from the European GNSS Service Centre (GSC) website.

The quarterly reporting of metrics in this report is implemented in line with the [OS-SDD] Issue 1.2

Issue 2.0 of the [SIS-ICD] is available since January 2021.

For an exhaustive description of the Minimum Performance Levels (MPLs), the reader is referred to the [OS-SDD].

Individual sections of such document have been referenced throughout this report when referring to MPL target values and calculation methods, indicating explicitly any relevant changes with respect to past OS-SDD version (Issue 1.1).

9 LIST OF ACRONYMS

Acronym	Definition		
AUL	Average User Location		
DF	(Galileo OS) Dual Frequency combination (E1/E5a, E1/E5b)		
DOP	Dilution of Precision		
ECEF	Earth Centred, Earth Fixed frame coordinates		
EUSPA	European Union Agency for the Space Programme		
F/NAV	Navigation message provided by the E5a signal [SIS-ICD]		
FOC	Full Operational Capability		
GGTO	GST-GPS Time Offset		
GMS	Galileo Mission Segment		
GPS	Global Positioning System		
G/S	Ground Segment		
GSC	European GNSS Service Centre		
GST	Galileo System Time		
HDOP	Horizontal Dilution of Precision		
HPE	Horizontal Positioning Error		
ICD	Interface Control Document		
I/NAV	Navigation message provided by the E1-B and E5b signals [SIS-ICD]		
IS	(Galileo) Initial Services		
MPL	Minimum Performance Level		
NAGU	Notice Advisory to Galileo Users		
OS	(Galileo Navigation) Open Service		
PDOP	Position Dilution of Precision		
SBDO	StandBy Duty Officer		
SDD	Service Definition Document		
SDM	Service Delivery Manager		
SF	(Galileo OS) Single Frequency (E1, E5a, E5b)		
SIS	Signal in Space		
SISE	Signal In Space Error vector (4-dimensional)		
SNGU	Service Notice to Galileo Users		
toE	Time of Ephemeris		
UTC	Universal Time Coordinated		
VPE	Vertical Positioning Error		
WUL	Worst User Location		

End of Document



European GNSS Service Centre:

https://www.gsc-europa.eu/